



# Acknowledgements

# **Ventura County Transportation Commission**

#### Commission

Tony Trembley, Chair Bryan MacDonald, Vice Chair Kelly Long, Immediate Past Chair

Claudia Bill-de la Peña, Immediate Past Chair

Robert Huber

Linda Parks

Mike Judge

Jim White

Lynn Edmonds

Matt Lavere

**Andy Sobel** 

Carmen Ramirez

Chris Enegren

William Weirick

Mike Johnson

**Richard Rollins** 

Daniel Chavez, Jr.

Tony Tavares, ex officio

#### Staff

Martin R. Erickson, Executive Director Claire Grasty, Director of Public Transit Dolores Lopez, Regional Transit Planner Jeni Eddington, Administrative Assistant

# Nelson\Nygaard Consulting Associates, Inc.

Monique Ho Donato Perez Ezra Pincus-Roth

The preparation of this report has been financed in part through grant[s] from the Federal Highway Administration and Federal Transit Administration, U.S. Department of Transportation, under the Metropolitan Planning Program, Section 104(f) of Title 23, U.S. Code. The contents of this report do not necessarily reflect the official views or policy of the U.S. Department of Transportation.

# **Table of Contents**

PLAN PURPOSE	
About Ventura County	2
REGIONAL DEMOGRAPHICS  Ventura County Population Factors  Population and Employment Projections  Travel-to-Work Characteristics	8
Travel Propensity and Accessibility Assessment	
INVENTORY OF TRANSPORTATION PROVIDERS	_
Public Fixed-Route Services	21 25 27
COMMUNITY INVOLVEMENT & GAPS AND NEEDS ASSESSMENT	29
Community Involvement & Stakeholder Engagement Process	29
Recent Planning Efforts	
GOALS, STRATEGIES & IMPLEMENTATION	41
Coordinated Transportation Plan	44
Detailed Profiles of Strategies	
CONCLUSION	
APPENDIX A	69
APPENDIX B	73
APPENDIX C	82



# **Plan Purpose**

The Ventura County Transportation Commission (VCTC), functioning as the regional transportation planning agency in Ventura County, has commissioned the 2022 update of the Coordinated Public Transit-Human Services Transportation Plan (or Coordinated Plan). This plan is an update of the Coordinated Plan from Fiscal Year (FY) 2016/2017 and will examine changes in Ventura County's demographic and mobility landscape.

## **ABOUT THIS PLAN**

#### **BACKGROUND**

Federal transit law requires projects selected to receive funding under the Enhanced Mobility for Individuals and Individuals with Disabilities (Section 5310) Program are "included in a locally developed, coordinated public transithuman services transportation plan," and that the plan be "developed and approved through a process that included participation by seniors, individuals with disabilities. representations of the public, private, and nonprofit transportation and human service providers and other members of the public" utilizing transportation services.

The 2022 update to the Coordinated Plan depended on the participation from numerous organizations and individuals throughout the County. Highlights of the planning process included:

Input from nearly 100
 representatives of transportation,
 health, and human services
 organizations reached through

- interviews, affinity group discussions, and a stakeholder survey distributed online
- Review of all relevant plans and studies since 2015, including the FY 2016/2017 Coordinated Plan
- Gaps and needs analysis particular to the critical Ventura County populations served by this Plan (people with disabilities, older adults, and people with low incomes)

The planning process for the Coordinated Plan began in the latter half of 2021 during the COVID-19 pandemic and when Governor Newsom's stay-athome order was still in effect. Although public transit use continued to decline and people traveled less except for the most essential trips, the types of needs highlighted in this plan and the relative urgency of these needs remained consistent throughout the planning process. It is still to be determined how these significant changes in travel patterns will impact transportation systems and transit use in the long-term. The region's priorities as reflected in the proposed strategies may shift as transportation providers begin to restore service.

#### ABOUT VENTURA COUNTY

Ventura County is bounded by Los Angeles County to the southeast, Kern County to the north, Santa Barbara County to the northwest, and the Pacific Ocean to the southeast (Figure 1). It covers an area of over 1,800 square miles, approximately 53% of which is national forest land. Of the land area that is not national forest, more than half is agricultural. Most of the population lives in the southern portion of the county.

Ventura County is divided into east and west sides by the Conejo Grade, a segment of the U.S. 101 freeway that, along with State Route 118, connects cities within the Conejo Valley to Camarillo and cities on the Oxnard Plain. Cities in the Santa Clara River Valley in West Ventura County have lower median incomes than those in East Ventura

County, which have a much more residents commuting into Los Angeles than the rest of the County.

Ventura County also includes four federally designated Urbanized Areas (UAs).

Oxnard/Ventura and Thousand Oaks/
Moorpark are categorized as large urban, with populations of over 200,000 people each. Simi Valley and Camarillo are categorized as small urban with populations of 50,000 to 200,000 people each. These locations are eligible for Federal Transit Administration (FTA) formula funding. The Ventura County Transportation Commission (VCTC) is the designated recipient of FTA section 5310 and Section 5307 apportionments for these four UAs.



# **Regional Demographics**

The following sections highlight the local characteristics and changes to Ventura County's demographic profile since the previous Coordinated Plan. Changing demographics change the transportation system—they can influence ridership, the provision of services and programs, and how future investments are made. Using data from the U.S. Census Bureau's American Community Survey and other relevant planning documents, these sections focus on key population groups that are at the core of Coordinated Planning: older adults, people with disabilities, people with low incomes, veterans, and youth.

#### **VENTURA COUNTY POPULATION FACTORS**

Since the last Coordinated Public
Transit-Human Services Transportation
Plan, which was adopted in 2017, the
County's population has increased by
1%—from 835,790 residents in 2014 to
847,263 residents in 2019. As shown in
Figure 2, this trend is reflected across
several of Ventura County's resident
groups. Using U.S. Census American
Community Survey 2015 to 2019 fiveyear estimate data as well as regional
and statewide population and
employment projection data, this
Coordinated Plan focuses on the needs

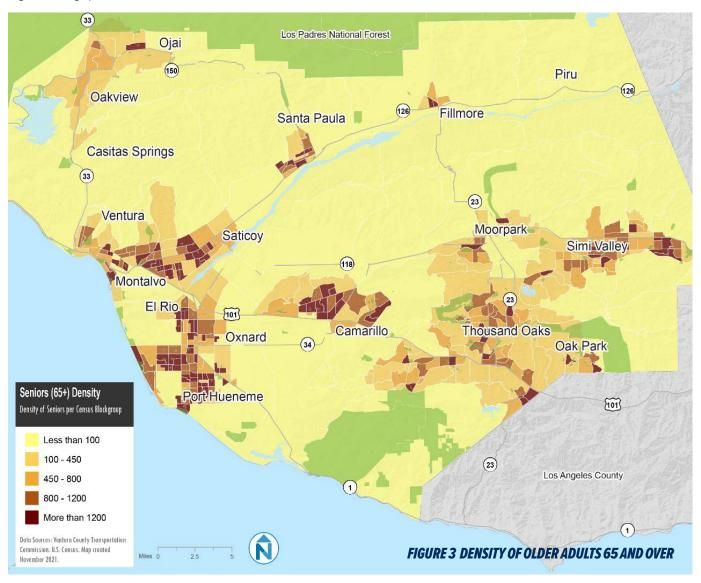
of older adults, people with disabilities, and people with low incomes.<sup>1</sup> As for an update to the 2017 Coordinated Plan, this Coordinated Plan also examines the needs of veterans and youth.

Today, a large portion of seniors (adults aged 65 and older) and people with disabilities live within Ventura County. Since the last plan, the portion of youth (aged 17 and under), people with low incomes (100% below the Federal Poverty Level), and veterans have decreased.

#### FIGURE 2 VENTURA COUNTY POPULATION FACTORS

Factors	2014	Percent of Total Population (2014)	2019	Percent of Total Population (2019)	Percent Change 2014 to 2019
Total Population	835,790		847,263		+1%
Persons age 65+	105,599	13%	127,628	15%	+21%
Persons age <17	208,063	25%	196,787	23%	-5%
Low-Income (100% FPL)	91,912	11%	74,645	9%	-23%
Persons with Disabilities	83,872	10%	91,637	11%	+9%
Veterans	46,464	6%	39,781	5%	-14%

<sup>&</sup>lt;sup>1</sup> While estimates for 2020 are available, the five-year estimate data for an area is the most reliable Census data set because they have larger samples and small margins of error.



### Older Adults

The median age of Ventura County's population in 2019 was 38.1, more than a year older than the county's median age in 2014 (36.9).<sup>2</sup> In comparison, the median age in Los Angeles County in 2019 was 36.5. Population projections, however, suggest Los Angeles County is aging at a faster rate than Ventura County.<sup>3</sup> As of 2019, adults over 65 make up 15% of the county's population, which is slightly above the percentage of senior residents within California as a whole (14%). Of those Ventura County residents over 65, 34% are

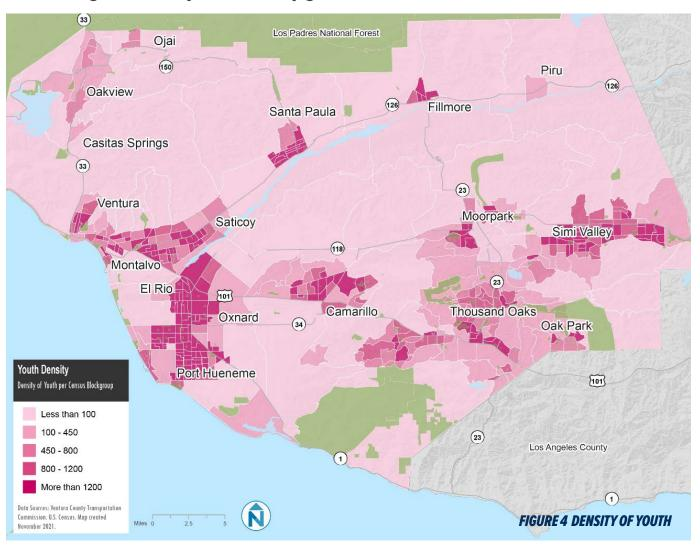
over 70 years old. In addition, the proportion of seniors living with independent living, ambulatory, or self-care difficulties (7%) has increased by 1% since the last plan.<sup>4</sup> As shown in (Figure 3), the highest densities of older adults are in west Ventura County in the Juanamaria, Serra, and Thille neighborhoods of Ventura; the Via Marina, Redwood, Bryce Canyon, and Blackstock neighborhoods of Oxnard; and in Camarillo between Las Posas Road and the U.S. 101 Freeway. Mobility will continue to be a challenge for seniors and

<sup>&</sup>lt;sup>2</sup> U.S. Census Bureau, American Community Survey, Table B01002: Median Age by Sex, 2019 5-Year Estimates
<sup>3</sup> California Department of Aging, Facts About California's Elderly, Accessed via https://aging.cva.gov/Data\_and\_Reports/Facts About California's Elderly/

<sup>&</sup>lt;sup>4</sup> U.S. Census Bureau, American Community Survey. Table S1810: Disability Characteristics, 2019 5-Year Estimates

transportation providers as a far greater proportion of the population loses their ability to drive. Studies have shown nearly 80% of older adults reside in suburban and rural communities and that nearly half of non-driving seniors stay home on any given

day due to the lack of public transit options. To support aging in place, services for seniors will need to increase at or ahead of the rate at which the senior population is growing in Ventura County.



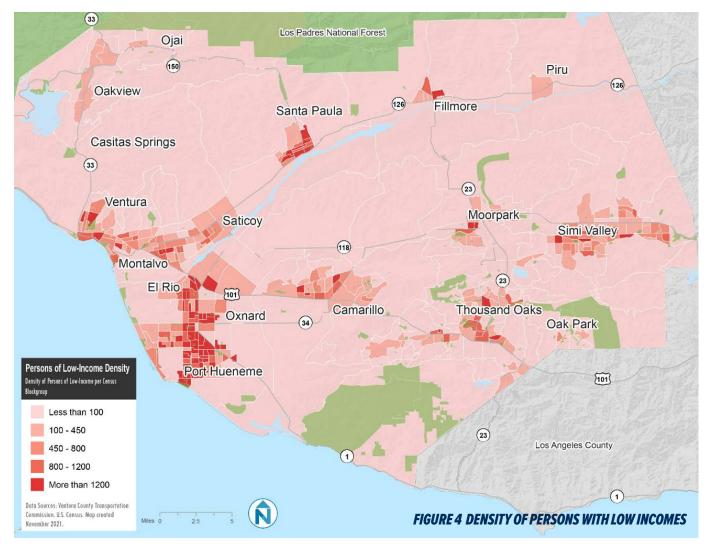
# Youth

Youth are defined in this plan as individuals aged 17 and younger. The youth population accounts for 23% of Ventura County's overall population but has decreased by 5% since the previous plan. Youth living below the federal poverty line account for nearly 3% of the County's overall population, a slight decrease from the previous plan. Like older adults, high densities of youth in

Ventura County reside throughout Central and Northwest Oxnard; south of U.S. 126 and scattered throughout Ventura; and central Camarillo and neighborhoods east of State Route 34. Many youths also reside in Santa Paula, Fillmore, and east Simi Valley west of Santa Susana Pass State Park (Figure 4).

<sup>&</sup>lt;sup>5</sup> NRDC. Stranded Seniors Need Public Transportation. November 2012.

<sup>&</sup>lt;sup>6</sup> U.S. Census Bureau, American Community Survey, Table S0101: Age and Sex, 2019 5-Year Estimates



# **People With Low Incomes**

The median household income in 2019 in Ventura County was \$88,131—higher than the overall statewide figure (\$75,235). Roughly 9% of Ventura County households have incomes below \$26,500,7 which is lower than the 13% statewide rate. *Of all workers in Ventura County at least 16 years old and whose incomes are 100% below the Federal Poverty Level, more than 70% drive alone to work.* Although 43% of public transit commutes are taken by people with low incomes,8 the majority still drive alone.9 Public transit, however,

continues to be a critical service, especially to those with few travel options. The trend is reflective of what is observed across California cities—as more people across the income spectrum purchase and drive their own vehicles, transit use declines such that the average transit rider is poorer over time relative to a city's population as a whole.<sup>10</sup> People with low incomes live all throughout Ventura County, with many residing in Oxnard, Ventura, towns along the Santa Clara Valley, Camarillo, Thousand Oaks, Moorpark, and Simi Valley (Figure 5).

<sup>&</sup>lt;sup>7</sup> 100% of the 2021 Federal Poverty Level

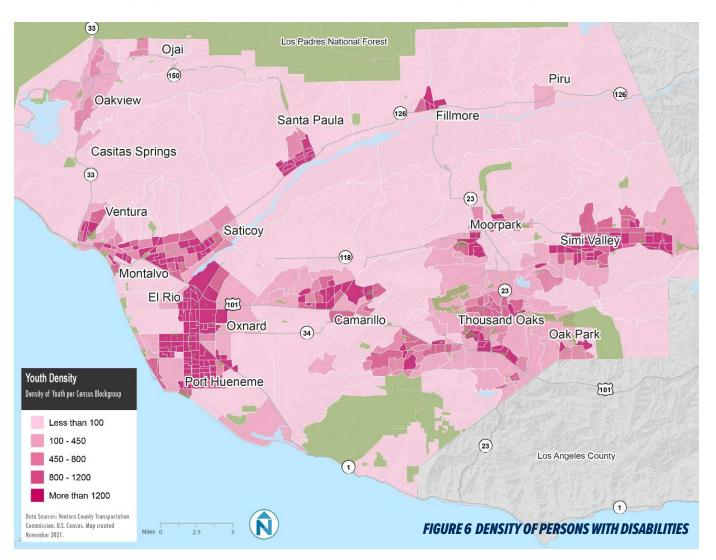
This plan defines low-income as 100% below the 2021 Federal Poverty Level.Facts\_About\_California's\_Elderly/

<sup>&</sup>lt;sup>9</sup> U.S. Census Bureau, American Community Survey, Table S0802: Means of Transportation to Work by Selected Characteristics, 2019 5-Year Estimates. Of all workers in Ventura County at least 16 years old and whose incomes are 100% below the Federal Poverty Level, more than 70% drive alone to work.

<sup>&</sup>lt;sup>10</sup> Julene Paul and Brian D. Taylor, Who lives in transit-friendly neighborhoods? An analysis of California neighborhoods over time. June 2021.

Since the previous plan, the number of low-income individuals in Ventura County decreased by 23%. This trend reflects changes observed in neighboring Los Angeles County, Santa Barbara County, and the state at large—across the same time span, the proportion of low-income

residents in Los Angeles County decreased by 18% and in Santa Barbara County by 17%.<sup>11</sup> These reductions are likely attributed to expanded employment and wage growth in the past decade, as well as out-migration of people with low incomes due to high housing costs.<sup>12</sup>



## **Persons With Disabilities**

The number of people living with a disability increased by 9% between 2014 and 2019. According to the U.S. Census, the most reported disability types in Ventura County include ambulatory difficult, followed by independent living and

cognitive difficulties. High densities of persons with disabilities are in the Bryce Canyon and Blackstock neighborhoods of Oxnard, areas north of State Route 126 in Santa Paula, and east of Central Avenue in Fillmore (Figure 6).

<sup>&</sup>lt;sup>11</sup> U.S. Census Bureau, American Community Survey, Table C17002: Ratio of Income to Poverty Level in the Past 12 Months, 2019 and 2014 5-Year Estimates

<sup>&</sup>lt;sup>12</sup> Los Angeles Times, Capitol Journal: High taxes be damned, the rich keep moving to California, March 2019.

#### **Veterans**

Like what was observed in the previous plan, the number of reported veterans in Ventura County continues to decline—between 2014 and 2019, the veteran population decreased by 14%. This downward trend is reflective of what is observed nationwide—between 2000 and 2018, the number of veterans in the United States declined by about a third, from around 26 million to 18 million. As of 2019, there were an estimated 39,781 veterans living in Ventura County, 5% of which are living below the Federal Poverty Level and 28% are living with a disability.

#### POPULATION AND EMPLOYMENT PROJECTIONS

To begin understanding how demographic shifts impact the provision of transit services, this Coordinated Plan analyzed a variety of statewide and regional population and employment data projections. Models from California Department of Finance (DoF), used for the FY 16/17 Coordinated Transportation Plan, and the Southern California Association of Governments (SCAG), which uses the latest U.S. Census data, adopt different assumptions and employ different approaches to analyzing forecast data. As a result, population projections and the magnitude of change vary by source.

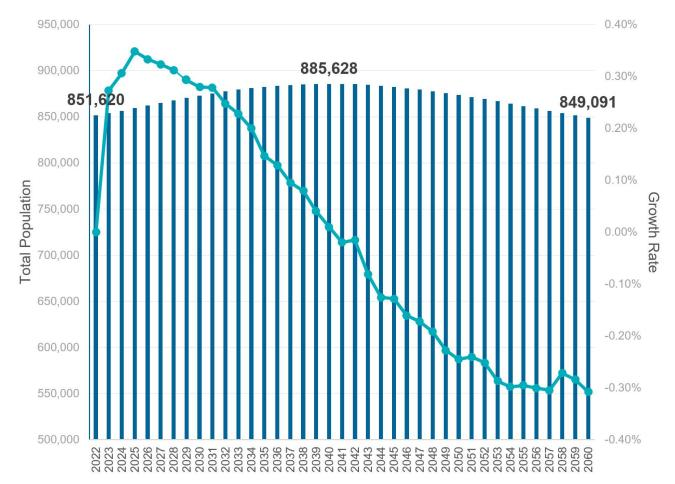


FIGURE 7 POPULATION PROJECTIONS FOR VENTURA COUNTY – CALIFORNIA DEPARTMENT OF FINANCE ESTIMATES®

<sup>&</sup>lt;sup>13</sup> U.S. Census Bureau, Census Bureau Releases New Report on Veterans, June 2020.

<sup>&</sup>lt;sup>14</sup> U.S. Census Bureau, American Community Survey, Table S2101: Veteran Status, 2019 5-Year Estimates

 $<sup>^{15}</sup>$  All data sources were published before the COVID-19 pandemic and do not reflect any possible effects on demographic trends.

According to California DoF estimates, Ventura County's total population increased by 1% since the FY 16/17 Coordinated Transportation Plan and is projected to increase until 2040 before seeing annual declines until 2060. Declining annual growth rates, however, will continue its downward trajectory until 2060. Similar growth rate trends are also reflected in regional estimates. The latest SCAG projections highlight declining annual growth in both population and employment until 2050, with Ventura's growth lagging behind the state and regional average.<sup>17</sup>

Employment projections and the magnitude of change also vary by source. All sources suggest future job growth in the near-term before gradually declining in subsequent decades. According to SCAG's latest projections, Ventura is expected to have job growth initially coming out of the pandemic, but then reverting close to 2019 levels. Growth projections in population-driven employment are also lower than previously estimated. Impacts on future employment due to the COVID-19 pandemic are yet to be determined.

Both the California DoF and SCAG data sets also anticipate older adults comprising an increasing share of the County's total population as Baby Boomers continue to age.<sup>20</sup> This is reflective of nationwide trends—in 2011, the oldest Baby Boomers turned 65 and every day, 10,000 more will cross that threshold, with steep increases expected until 2029. This significant shift is

expected to level off over time, but not decline.<sup>21</sup>

The rise in older adults may have significant implications for the provision of public transit in the region. In addition, older adults with difficulties walking and those who are unable to drive are less likely to receive regular health check-ups, are less civically engaged, and more socially isolated compared to those who do not experience these mobility challenges.

### TRAVEL-TO-WORK CHARACTERISTICS

In 2019, Ventura County's population of working age adults over the age of 16 was 407,902, a 5% increase from 2014.<sup>22</sup> Most of Ventura County's working age adults (79%) travel to work by car, truck, or van, a notable drop from 2014 estimates (89%) and greater than statewide estimates (73%). Ventura County workers carpool to work at a rate of 11%, which is slightly higher than state rates (10%).

Like the 2017 Coordinated Plan, the percentage of those taking public transportation to work in Ventura County is significantly lower when comparing to statewide rates. Around 1% of working age adults commute by public transit in Ventura County compared to 5% of working age adults in the state. While the overall number of public transportation commuters in Ventura County increased since the previous plan, the proportion of workers commuting by public transit decreased.

<sup>&</sup>lt;sup>16</sup> The State of California Department of Finance, P-2: County Population Projections (2010-2060), 2019 Baseline

<sup>&</sup>lt;sup>17</sup> Southern California Association of Government, Ventura County Preliminary Growth Projections for Connect Socal 2024, 2022

<sup>&</sup>lt;sup>18</sup> The State of California Department of Finance, P-2: County Population Projections (2010-2060), 2019.

<sup>&</sup>lt;sup>19</sup> Southern California Association of Government, Ventura County Preliminary Growth Projections for Connect Socal 2024, 2022.

<sup>&</sup>lt;sup>20</sup> The State of California Department of Finance, P-2: County Population Projections (2010-2060), 2019

<sup>&</sup>lt;sup>21</sup> Pew Research Center, Baby Boomers Approach 65—Glumly, December 20, 2010.

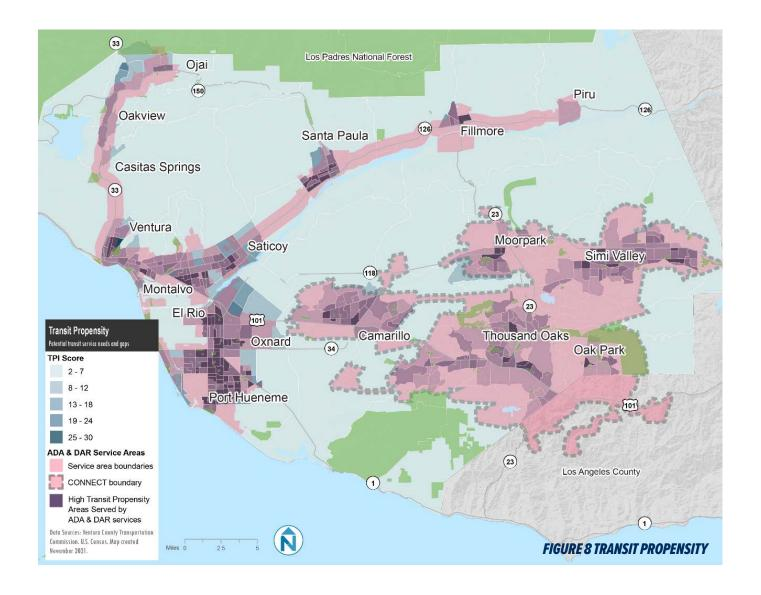
<sup>&</sup>lt;sup>22</sup> U.S. Census Bureau, American Community Survey, Table S0802: Means of Transportation to Work by Selected Characteristics, 2019 5-Year Estimates

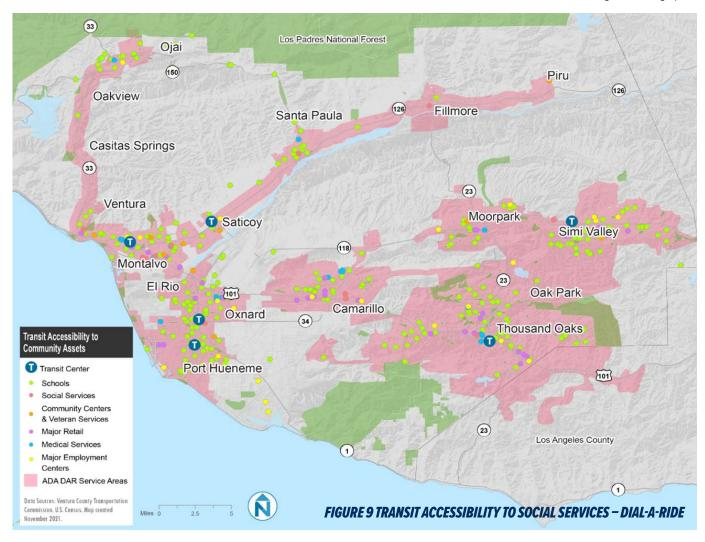
# TRANSIT PROPENSITY AND ACCESSIBILITY ASSESSMENT

The following section identifies where Ventura County's transit coverage gaps and underserved areas are for older adults, people with low incomes, people with disabilities, veterans, and youth. It provides an overall view of areas in Ventura County where individuals who are likely to utilize public transit services live, while also highlighting where fixed-route and dialaride services are provided. These findings are based on analysis of demographic data.

# Transit Propensity and Service

Figure 8 illustrates transit propensity for various population groups in specific parts of Ventura County. Transit propensity is a composite measure of the highest concentrations of potential riders for public transportation in the area. Areas in dark blue represent Census block groups with higher transit propensity index scores, which indicate where high transit propensity groups tend to live. Areas where colors are blended, or shown in purple, illustrate where transit service is provided (pink overlay) in high transit propensity





block groups. If a block group is dark blue or purple and falls outside of where the transit service is provided, it means residents of that block group who have a high propensity for transit use are not being served by transit. Often, densely populated communities with people who identify as Black, Indigenous, or people of color (BIPOC), have low incomes, live with a disability, do not speak English as their primary language, and do not own a personal vehicle have a higher propensity for transit use and thus are more likely to ride the bus, use dial-a-ride, or use ADA paratransit.

In Ventura County, people who are more likely to use transit live in more populated areas like the City of Ventura and the west side of Oxnard. High transit propensity groups in more isolated parts of the county are located between State Route 126 and West Santa Paula Street and along the railroad tracks and Highway 150 in Santa Paula. In Simi Valley, these populations are found along East Los Angeles Avenue. Most high transit propensity groups in Ventura County have access to dial-a-ride services. Areas that fall outside of a dial-a-ride service area include parts of northern Santa Paula and unincorporated



areas east of Ventura, where much of the neighborhood is agricultural. Residents with a high propensity for transit use in neighborhoods along State Route 126 are served by Valley Express paratransit.

The county's accessibility to community amenities via dial-a-ride is illustrated in (Figure 9). Community amenities include the following:

- Schools: K-12 schools and colleges
- Social Services: County human services agencies, social service agencies, children and family services, and non-profit organizations providing

- social services and family health services
- Community Centers and Veteran
   Services: Local community centers and veteran service offices
- Major Retail: Large retail centers that include shopping centers, plazas, malls, and town squares
- Medical Services: Hospitals, medical centers, and dialysis centers
- Major Employment Centers: Major employment centers as identified by the State of California's Employment Development Department

People can access human and social service agencies, community centers, Veteran services, major retail, and medical centers throughout the county via dialaride services as many of these services are centrally located. Several schools located in more remote, agricultural areas near Ojai and in Santa Paula as well as major employment centers near Port Hueneme (Naval Air Station Point Mugu) fall outside of the coverage area for dial-a-ride services.

Several K-12 schools in the northern and central areas of Ventura County in Ojai, in Santa Paula along State Route 150 and north of State Route 126, in northwest Camarillo, and in Oak Park east of State Route 23 are not well-served by fixed-route transit service (Figure 10). Some major employment centers such as both Naval Base Ventura County Point Mugu and Port Hueneme and near Oak Park are also not easily accessible by fixed-route transit service.





# Inventory of Transportation Providers

Important to the Coordinated Plan is cataloging and assessing available transportation resources (services, providers, and funding). The intent of this inventory is to increase awareness of transportation resources available in Ventura County and to identify duplicative services, existing coordination efforts, and opportunities to expand coordination.

#### **PUBLIC SYSTEMS**

Ventura County's public transit systems include fixed-route bus service, demand response dial-a-ride, and regional rail.

#### **PUBLIC FIXED-ROUTE SERVICES**

Public transit agencies providing fixed-route service operate according to published scheduled routes. There are nine fixed-route transit operators based in Ventura County, which are described below (Figure 11 and Figure 12). Detailed information on fares and ADA paratransit eligibility requirements are provided in the Appendix.

#### FIGURE 11 SUMMARY TABLE OF FIXED-ROUTE PUBLIC TRANSIT SERVICE

Primary County Served	Providers	Hours of Operation	Service Area
Ventura County	Camarillo Area Transit (CAT) Fixed-route Service	Weekdays: 8 a.m 4:30 p.m.	Leisure Village, the Camarillo Library, Pleasant Valley Hospital, and the Camarillo Community Center
	Camarillo Area Transit (CAT) Trolley Service	Sun-Thurs: 10 a.m 6 p.m. Fri-Sat: 10 a.m 10p.m.	Metrolink, Camarillo Plaza, Premium Outlets Promenade, Old Town, Dizdar Park
	Gold Coast Transit District (GCTD) Fixed-route Service	Weekdays: 4:45 a.m 10:14 p.m. Weekends: 5:21 a.m 10:01 p.m.	Oxnard, Ojai, Port Hueneme, Ventura, and unincorporated areas of Ventura County
	Kanan Shuttle	Weekdays: 7 a.m 5:40 p.m.	Agoura Hills and Oak Park, schools and residential neighborhoods near Kanan Road
	Moorpark City Transit	Weekdays: 6:15 a.m 6:00 p.m.	Moorpark City Hall and the Library, the Metrolink Station, Moorpark College, and the Career Education Center

# FIGURE 11 SUMMARY TABLE OF FIXED-ROUTE PUBLIC TRANSIT SERVICE (CONTINUED)

Primary County Served	Providers	Hours of Operation	Service Area
Ventura County	Ojai Trolley	Weekdays: 6:36 a.m 7:27 p.m.	Meiners Oaks, Mira Monte, and the City of Ojai
	Simi Valley Transit (SVT) Fixed-route Service	Weekdays: 5 a.m 8:09 p.m. Saturdays: 5:30 a.m 8:16 p.m.	Simi Valley Hospital, Royal High School, and Simi Valley Metrolink
	Thousand Oaks Transit (TOT) Fixed-route Service	Weekdays: 6 a.m 6 p.m. Saturdays: 8 a.m 6 p.m.	Thousand Oaks, Newbury Park, and surrounding areas. Seasonal route to Zuma Beach in Malibu also provided.
	Valley Express Transit Fixed-route Service	Weekdays: 6:15 a.m 7:45 p.m. Weekends: 8 a.m 5:45 p.m.	Heritage Valley
	VCTC Intercity Transit Fixed-route Service	Weekdays: 4:30 a.m 9:30 p.m. Weekends: 6:30 a.m 8 p.m.	Locations throughout and within neighboring areas of Ventura County
Los Angeles	LA Metro Local Route 161	Weekdays: 5:18 a.m 8:52 p.m. Weekends: 6:14 a.m 8:58 p.m.	San Fernando Valley, Westlake Village, Agoura Hills, Thousand Oaks
	LADOT Commuter Express Route 422	Weekday Morning Service: 4:55 a.m 9:31 a.m. (from LA) Weekday Evening Service: 1:55 p.m. to 8:17 p.m. (from Thousand Oaks)	Downtown Los Angeles, Hollywood, San Fernando Valley, Westlake Village, Agoura Hills, Thousand Oaks



# Camarillo Area Transit (CAT)

The City of Camarillo operates CAT, which provides fixed-route and general purpose and paratransit dial-a-ride service in the city of Camarillo. Fixed-route service operates between 8:00 a.m. to 4:30 p.m. on weekdays with one-hour headways. Destinations include Leisure Village, the Camarillo Library, Pleasant Valley Hospital, and the Camarillo Community Center. The city also operates a trolley service

connecting Metrolink to restaurants and retail destinations. The trolley operates Sunday through Thursday from 10:00 a.m. to 6:00 p.m. and Friday and Saturday from 10:00 a.m. to 10:00 p.m., departing every half hour. Trolley destinations include Metrolink, Camarillo Plaza, Premium Outlets Promenade, Old Town, and Dizdar Park.

# Gold Coast Transit District (GCTD)

Gold Coast Transit District (GCTD) provides fixed-route and paratransit service in Oxnard, Ojai, Port Hueneme, Ventura, and unincorporated areas of Ventura County. GCTD is the largest provider of public transit in the county, with a fleet of 56 fixed-route buses and 24 paratransit buses and vans. GCTD's fixed-route network is comprised of 16 routes, with service hours ranging from 4:45 a.m. to 10:14 p.m. on weekdays, and from 5:21 a.m. to 10:01 p.m. on weekends.

## Kanan Shuttle

The Kanan Shuttle operates in Agoura Hills and Oak Park, serving schools and residential neighborhoods near Kanan Road. Other destinations include Oak Park Community Center, Oak Park Library, and retail centers along Kanan Road and Thousand Oaks Boulevard, Riders can transfer to LA Metro Route 161 and LADOT Commuter Express buses at Roadside Drive, Canwood Road, and Thousand Oaks Boulevard. All buses are ADA compliant and provide bus racks. Service is offered on weekdays between 7:00 a.m. and 5:40 p.m., free of cost, with 10- to 30-minute headways during morning service and 1-hour headways during evening peak hours.

# **Moorpark City Transit**

Moorpark City Transit operates two routes from 6:15 a.m. to 6:00 p.m. on weekdays, with 60- to 70-minute headways during peak hours. Destinations include Moorpark City Hall and the Library, the Metrolink Station, Moorpark College, and the Career Education Center.



# Ojai Trolley

The Ojai Trolley operates fixed-route service in Meiners Oaks, Mira Monte, and the City of Ojai. The trolley has two routes, A and B. Both cover most stops, except for the eastern end of the service area (served by Trolley A) and service to the Ojai Valley Inn (served by Trolley B). On weekdays, Route A runs from 6:36 a.m. to 7:27 p.m. with one-hour headways. On weekends, Route A runs from 7:06 a.m. to 5:57 p.m. two-hour headways and Route B, offered only on weekends, operates from 8:06 a.m. to 7:55 p.m. with two-hour headways. Routes A and B alternate every hour during weekend service and, since most stops are serviced by both routes, headways are one hour, except for locations served by a single route. There are plans to resume Route B weekday service, but this effort has been delayed due to COVID-related impacts. The trolley serves Nordhoff High School, the Ojai Valley Community Hospital, the Ojai Avenue park-and-ride, and the Arcade Shopping Plaza.



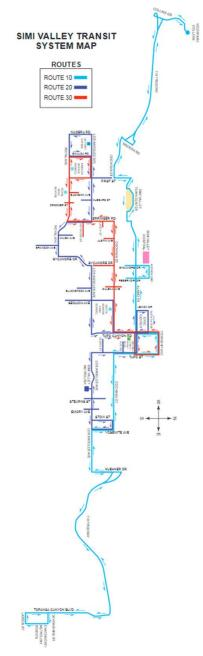
# Simi Valley Transit (SVT)

Simi Valley Transit (SVT) provides fixedroute and ADA/dial-a-ride services throughout Simi Valley. The City of Simi Valley also participates in CONNECT InterCity, an intercity regional ADA/ dial-a-ride service.

SVT operates three bus routes with weekday service running from 5:00 a.m. to 8:09 p.m. Weekday headways during peak hours range from 30 to 100 minutes. Saturday service runs from 5:30 a.m. to 8:16 p.m. Destinations served include Simi Valley Hospital, Royal High School, and Simi Valley Metrolink.

# Thousand Oaks Transit (TOT)

Thousand Oaks Transit (TOT) operates five local fixed-route buses in Thousand Oaks, Newbury Park, Westlake Village, and surrounding areas as well as one seasonal route to Zuma Beach in Malibu. Weekday service operates from 6:00 a.m. to 6:00 p.m. and Saturday service operates from 8:00 a.m. to 6:00 p.m. Average headways are one hour across all routes. Key destinations served include the Civic Arts Plaza, Ventura County Health Care Agency, Los Robles Hospital, Grant R. Brimhall Library, and the Goebel Adult Community Center.



# Valley Express Transit Service

Valley Express operates fixed-route, ADA paratransit, and general public dial-a-ride throughout Heritage Valley. The service is provided by a cooperative agreement between VCTC, the County of Ventura, and the cities of Fillmore and Santa Paula. VCTC manages and administers the service.

Valley Express operates four fixed routes operating between 6:15 a.m. to 7:45 p.m. on weekdays and 8:00 a.m. to 5:45 p.m. on weekends. Weekday headways during peak hours range from 25 minutes to two hours, depending on the route. Connections to key destinations in Santa Paula include the Santa Paula Medical Center and Hospital, the senior center, the Boys & Girls Club, Blanchard Community Library, and City Hall. Destinations served by the Fillmore route include City Hall, the library, Mercado La Plaza, the Fillmore Active Adult Center. and the Fillmore Terminal. Destinations along the Piru route include Fillmore High School, Piru Square, Valle Naranjal, and Rancho Sespe Apartments.

# **VCTC Intercity Transit**

VCTC Intercity Transit operates fixed-route service that connects various locations throughout and within neighboring areas of Ventura County. Hours of operation are between 4:30 a.m. and 9:30 p.m. on weekdays, and from 6:30 a.m. to 8:00 p.m. on weekends.

# LA Metro Local Route 161

LA Metro's Local Route 161 offers connections between the Canoga Park (G Line / Orange) Station in Los Angeles and the Thousand Oaks Transit Center via Westlake Village, Agoura Hills, and Calabasas. Route 161 operates Monday through Friday, from 5:18 a.m. to 8:52 p.m. and on Saturdays and Sundays from 6:14 a.m. to 8:58 p.m. with one-hour headways. Key destinations served by Route 161 include the Thousand Oaks Civic Arts Plaza, Westlake Plaza, North Ranch Mall, Promenade at Westlake, the Caltrans Park & Ride on Roadside Drive and Kanan Road, and Gateway Plaza in Woodland Hills.

# LADOT Commuter Express 422

The Los Angeles Department of Transportation (LADOT) runs 14 commuter express routes with Route 422 connecting Hollywood to the San Fernando Valley and Thousand Oaks. Morning service operates between 4:55 to 9:31 a.m., traveling from Los Angeles to Thousand Oaks with 10 to 30-minute headways. Evening service runs between 1:55 p.m. and 8:17 p.m., traveling from Thousand Oaks to Los Angeles with 20 to 30-minute headways. Route 422 offers service to Janss Marketplace, Thousand Oaks Civic Arts Plaza, and Westlake Village Marketplace as well as Warner Center and Kaiser Woodland Hills in the San Fernando Vallev.

Commuter Express operates on a zone-based system. Fare payment is based on the number of zones that are crossed during a trip. Route 422 spans three fare zones. Riders can pay per trip, with discounts offered to riders who are aged 65 and older, have a disability, or are a Medicare cardholder. Riders can also purchase 20-trip tickets and 31-day commuter passes stored on a TAP card at a discounted rate.

#### PUBLIC DEMAND RESPONSE SERVICES

Transit agencies receiving federal funds must adhere to the American with Disabilities Act (ADA), which requires providing complementary paratransit service to individuals who are unable to use fixed-route service because of a disability. Public transit agencies also provide demand response transportation services, where customers must reserve trips in advance and meet certain eligibility

requirements. Demand response services vary, with some delivering riders to the nearest curb (curb-to-curb), building entrance (door-to-door), or even within the building (door-through-door) (Figure 13). Demand response services also vary in price with fares that may exceed that of fixed-route service. Pricing and eligibility requirements across providers are reflected in the Appendix.

#### FIGURE 13 SUMMARY TABLE OF DEMAND RESPONSE SERVICES

Providers	Service Type	Hours of Operation	Service Area
Camarillo Area Transit Dial-a-Ride	Dial-a-ride (available for the general public)	Weekdays: 6 a.m 9 p.m. Saturday: 8 a.m 9 p.m. Sunday: 8 a.m 5 p.m. *Reservations should be made at least 24 hours in advance	Anywhere within Camarillo limits for any trip, except for school trips
CONNECT InterCity Regional ADA/ Dial-a-Ride Service	ADA/dial-a-ride	Weekdays: 6 a.m 6 p.m. (last pick-up at 5:30 p.m.) Saturday: 8 a.m 6 p.m. (last pick-up at 5:30 p.m.)	Throughout most of eastern Ventura County, including service to Moorpark, Thousand Oaks, Simi Valley, Somis, Camarillo, Agoura Hills and nearby unincorporated places
Gold Coast Transit District GO ACCESS	Origin-to-destination transportation	Weekdays: 5 a.m 12 a.m. Saturday: 5 a.m 12 a.m. Sunday: 7 a.m 12 a.m.	Ojai, Oxnard, Port Hueneme, Ventura, and unincorporated areas between these cities
Moorpark City Transit ADA Paratransit & Senior Dial-a-Ride	Senior dial-a-ride	Weekdays: 6 a.m 6 p.m. Saturday: 8 a.m 6 p.m.	Moorpark
Moorpark City Transit ADA Paratransit & Senior Dial-a-Ride	Disabled Paratransit	Weekdays: 6 a.m 6 p.m. Saturday: 8 a.m 6 p.m.	Moorpark and the cities served by Senior Dial-a-Ride with transfers to Los Angeles County
Simi Valley Transit Dial-a-Ride	Origin-to-destination, shared ADA/ dial-a-ride rides. ADA-certified individuals can request door-to-door service.	Weekdays: 5:15 a.m 8 p.m. Saturday: 5:30 a.m 8 p.m.	Within Simi Valley city limits

#### FIGURE 13 SUMMARY TABLE OF DEMAND RESPONSE SERVICES (CONTINUED)

Providers	Service Type	Hours of Operation	Service Area
Thousand Oaks Transit Dial-a-Ride	Door-to-door dial-a-ride program for seniors 65 and older. ADA para-transit service for disabled passengers unable to use public transportation.	Weekdays: 6 a.m 7 p.m. Weekends: 8 a.m 7 p.m.	Thousand Oaks, Westlake Village, Agoura Hills, and unincorporated areas of Newbury Park, Oak Park, Ventu Park, Lynn Ranch, Rolling Oaks, Hidden Valley, and Lake Sherwood
Valley Express Dial-a-Ride/ADA Paratransit	Shared bus service available to the general public with priority given to seniors 65 and older and ADA-certified individuals	Weekdays: 5:45 a.m 7:45 p.m. Weekends: 8 a.m 6 p.m.	Santa Paula, Fillmore, Piru, and the unincorporated areas that make up Heritage Valley

#### Camarillo Area Transit Dial-A-Ride

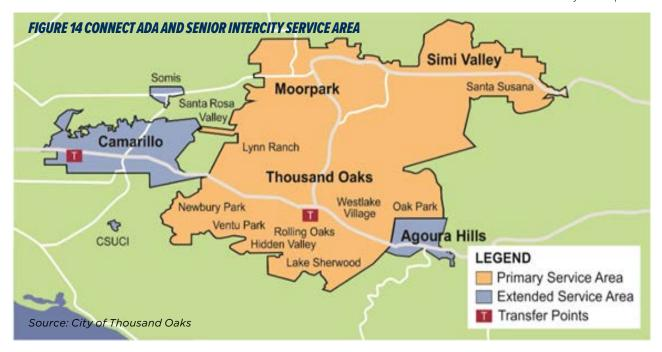
CAT dial-a-ride is available for the general public, with service offered anywhere within city limits for any trip, except for school trips. Weekday hours of operation are between 6:00 a.m. to 9:00 p.m., Saturday from 8:00 a.m. to 9:00 p.m., and Sunday from 8:00 a.m. to 5:00 p.m. Reservations should be made at least 24 hours in advance.

# CONNECT InterCity Regional ADA/ Dial-A-Ride Service

CONNECT InterCity Regional ADA/dial-a-ride service allows seniors 65 and older and passengers who are ADA certified to travel throughout most of eastern Ventura County without having to transfer between transit providers. The service is provided through an agreement between the cities of Thousand Oaks, Simi Valley, Moorpark, and Ventura County as members of the East County Transit Alliance. The service transports riders to various locations including Moorpark,

Thousand Oaks, Somis, Simi Valley, Agoura Hills, the CSUCI campus, Camarillo, and nearby unincorporated places such as Newbury Park and Santa Susana Knolls (Figure 14). CONNECT uses an origin requirement: as long as the origin of the trip is in the Primary Service Area on Figure 14, CONNECT will serve the full round trip to anywhere in the Primary or Extended Service areas. If service originates in Camarillo, the trip to the Primary Service Area will be provided by CAT, rather than CONNECT but no transfers are necessary.

CONNECT also assists with transfers for trips to the LA ACCESS area (ADA only) Monday to Friday, with transfers taking place at the Thousand Oaks Transportation Center or at the Carl's Jr at Westlake Blvd. and Townsgate Rd. Connections to the GO ACCESS service area are also arranged by CONNECT via the Camarillo transfer point, Monday through Saturday. Lastly, connections are also available to SVT's fixed route bus 10, which can be completed anywhere along the route within the CONNECT service area.



#### Gold Coast Transit District GO ACCESS

GO ACCESS is GCTD's paratransit service, providing origin-to-destination transportation for people with disabilities who cannot use existing fixed-route service. Reservations must be made one day in advance, although same-day trips might be provided based on availability. All vehicles provided wheelchair access, and personal care assistants can ride at no cost.

# Moorpark City Transit ADA Paratransit & Senior Dial-A-Ride

The City of Moorpark offers Senior Dial-a-Ride service to individuals aged 65 and older, as an origin to destination service throughout Moorpark. Moorpark ADA Paratransit service is also available for any person with a disability, regardless of age. The service provides origin to destination service through Moorpark, Agoura Hills, Camarillo, Simi Valley, Thousand Oaks, Oak Park, and Westlake Village. To qualify, individuals must be ADA certified. ADA Paratransit provides connections to LA ACCESS via the Thousand Oaks

Transportation Center, though both agencies must be notified in advance.

Same-day reservations must be made at least two hours in advance of needing the ride for both Senior Dial-a-Ride and ADA Paratransit for trips within Moorpark. Passengers traveling outside of Moorpark, traveling for an appointment, or using mobility device are encouraged to call at least one day in advance. Services are available from 6:00 a.m. to 6:00 p.m. on weekdays, and 8:00 a.m. to 6:00 p.m. on Saturdays (excluding holidays). The fare is \$2.00 each way for travel within Moorpark and \$6.00 each way for travel to another city. Additional fares are required when transferring to LA ACCESS or Gold Coast GO ACCESS.

Additionally, the City of Moorpark is a member of the East County Transit Alliance, which operates CONNECT InterCity DAR. Eligible residents can use this service to travel outside of Moorpark (see CONNECT InterCity Regional ADA/Dial-A-Ride Service description above).

# Simi Valley Transit Dial-A-Ride

Simi Valley Transit provides origin-to-destination, shared ADA/dial-a-ride rides to seniors 65 and older and individuals with special needs who are ADA certified. ADA-certified individuals can request door-to-door service. Simi Valley also participates in CONNECT InterCity Regional ADA/dial-a-Ride Service (see CONNECT InterCity Regional ADA/dial-a-ride Service section for more information).

## Thousand Oaks Transit Dial-A-Ride

The City of Thousand Oaks' door-to-door dial-a-ride program serves passengers aged 65 and older and individuals holding an ADA card. Customers can use the service for medical appointments and shopping trips, or to run errands. The service is provided by the City of Thousand Oaks, Westlake Village, Agoura Hills, and

the county's unincorporated areas of Oak Park, Newbury Park, Ventu Park, Rolling Oaks, Lynn Ranch, Hidden Valley, and Lake Sherwood. Service is provided from 6:00 a.m. to 7:00 p.m. on weekdays, and 8:00 a.m. to 7:00 p.m. on weekends.

# Valley Express Dial-A-Ride

The Valley Express Dial-a-Ride service is a shared bus service taking passengers to Santa Paula, Fillmore, Piru, and the unincorporated areas that make up Heritage Valley. The service is available to everyone, with priority given to riders with ADA certification and seniors 65 and older. Same-day reservations are available and can be reserved up to a week in advance, however, service is provided based on space availability. Same-day reservations are exempt from ADA paratransit regulations. ADA paratransit trips are also guaranteed when reserved at least one day in advance.



## REGIONAL RAIL & COMMERCIAL INTERCITY BUS

Several regional rail and commercial intercity bus operators provide service that connects Ventura County to neighboring counties in the Southern California region.

#### Metrolink

The Metrolink Ventura County Line includes stations in East Ventura, Oxnard, Camarillo,

Moorpark, and Simi Valley. Metrolink provides access to key destinations in Los Angeles County, including Van Nuys, the Burbank Airport, Glendale, and LA's Union Station.

Seven inbound and seven outbound lines operate from 5:02 a.m. to 8:15 p.m. on weekdays. On Saturdays, the inbound route from East Ventura to Union Station runs from 8:15 a.m. to 10:05 a.m. and the outbound route from 4:28 p.m. to 6:19 p.m. Pricing varies by origin and destination.

#### FIGURE 14 CONNECT ADA AND SENIOR INTERCITY SERVICE AREA



# Ventura County Airporter Shuttle

The Ventura County Airporter Shuttle operates 10 daily round trips between Ventura and Oxnard to the Los Angeles International Airport (LAX). Operating between 4:30 a.m. to 9:30 p.m. with one- to two-hour headways, the Airporter Shuttle picks up passengers from the Four Points Sheraton on Schooner Drive and from the Courtyard Marriott on Esplanade Drive. Service to Ventura is offered between 7:00 a.m. to 9:30 p.m. with 90-minute to two-hour headways. Fares are \$45.00 for adults and \$30.00 for children 12 and under, with an additional \$5.00 surcharge to account for high fuel prices.

#### **Amtrak**

Amtrak is a nation-wide rail service operating in 46 states, Washington D.C., and Canada. Amtrak operates two routes in Ventura County: The Pacific Surfliner, which provides four round trips between San Diego and Goleta with two trips extending to San Luis Obispo. Ventura County stops include Ventura, Oxnard, Camarillo, Moorpark, and Simi Valley.<sup>24</sup> The Coast Starlight, which provides one trip a day between Los Angeles and Seattle with stops located in Oxnard and Simi Valley.

# **Greyhound**

Greyhound is the largest provider of intercity bus transportation, with more than 2,400 destinations in North America. Amtrak passengers also use Greyhound to connect to cities on Amtrak Thruway service (bus tickets are purchased with rail fares). In Ventura County, passengers on Greyhound can also connect to other local and regional transit networks at the Oxnard Transit Center, including VCTC Intercity and Gold Coast Transit.

#### **FlixBus**

FlixBus is a European intercity bus company with service offered through the U.S. FlixBus has a stop in Ventura on Harbor Boulevard, which connects to destinations throughout California, including the Bay Area, Los Angeles, and San Bernadino.

#### International Bus Lines

Formerly known as Transportes
Intercalifornias, International Bus Lines has been operating for more than 25 years, serving destinations across California and the state of Baja California. International Bus Lines makes stops at the Oxnard Transit Center.



<sup>24</sup> Amtrak, Pacific Surfliner Timetable Effective May 25, 2022. Accessed via https://www.pacificsurfliner.com/globalassets/pdfs/schedules/930390270\_pacific-surfliner-timetable\_may\_2022.pdf/

### **MOBILITY MANAGEMENT SERVICES**

Mobility management services focus on meeting individual customer needs through a range of transportation options and service providers. Mobility management services coordinate services and providers to promote a more efficient transportation service delivery system. This often involves managing, providing support for, and helping to coordinate transportation services to customers.

# Mobility Management Partners, Inc.

Under contract with VCTC, Mobility
Management Partners is a non-profit
organization that provides travel training to
help individuals safely use public and
alternative transportation options,
education on ADA certification and
eligibility requirements, a Mobility
Management Call Center, and Mobility
Management services. Based in Camarillo,
Mobility Management Partners provide
ADA certification to determine if persons
with disabilities can use public
transportation and to assess their eligibility
for paratransit services.

#### SPECIALIZED TRANSPORTATION

In addition to publicly provided services, there are numerous transportation services available through non-profit organizations and private transportation providers. Some of these services are available to the general public while others are exclusive to registered clients.

# All Transport Care

All Transport Care provides nonemergency medical transportation services and services for individuals with limited body flexibility, who are bed-bound, and/or who use wheelchairs. Service is provided to active patients in Los Angeles and Ventura Counties.

# A to B Transport, LLC

Serving Ventura and neighboring counties, A to B Transport provides non-emergency medical transportation services to individuals with mobility limitations, focusing on ambulatory, wheelchair, gurney, and specialty services.

# Ventura Transit System (VTS)

Ventura Transit System (VTS) provides general transportation services serving corporate accounts, schools, and airports. VTS is handicapped accessible and provides senior and student discounts.

## Camarillo Health Care District

Camarillo Health Care District provides door-through-door transportation for daily living activities and for non-emergency medical appointments. Vehicles can accommodate wheelchairs, oxygen canisters, and other mobility devices. Services are provided throughout Ventura County and to Kaiser Hospital in Woodland Hills between 8:00 a.m. and 4:00 p.m. Rides must originate within District boundaries or sphere of influence, which includes the Greater Camarillo Area, Somis, and parts of the Santa Rosa and Las Posadas Valleys.

# Caregivers Volunteers Assisting the Elderly

Caregivers is a non-profit organization serving seniors throughout Ventura County. In addition to providing a variety of non-professional services, volunteer caregivers provide transportation to medical appointments or for local errands. Service is available in Camarillo, Conejo Valley/Thousand Oaks, Fillmore, Moorpark, Ojai, Oxnard, Port Hueneme, Santa Paula, Simi Valley, and Ventura.

# Conejo Valley Village

The Conejo Valley Village is a non-profit providing members access to a network of trained and vetted local volunteers.

Memberships cover two-way or one-way trips for shopping, errands, and appointments. Volunteers can make multiple stops and offer assistance at destinations. Memberships cost \$50.00 per month for individuals, and \$75.00 for households of up to three people. The service area includes Thousand Oaks, Westlake Village, Newbury Park, Oak Park, and surrounding communities.

# **HELP** of Ojai

HELP of Ojai is a full-time, basic needs provider, operating nine separate programs ranging from senior nutrition to homeless services. HELP of Ojai also provides transportation services for seniors and individuals with disabilities to access grocery stores and medical services within the Ojai Valley.

#### Gold Coast Health Plan

Gold Coast Health Plan (GCHP) provides non-emergency medical transportation via ambulance vehicles, litter vans,<sup>25</sup> wheelchair accessible vehicles (WAVs), and air transportation. Service is available for medical appointments covered by GCHP and will not be provided if the service is not covered by Medi-Cal. Individuals request non-emergency medical transportation through their provider. Once approved, Ventura Transit Systems schedules the ride. GCHP can reimburse mileage for trips taken with friends.

# VC Area Agency on Aging

The Ventura County Area Agency on Aging runs the ElderHelp Transportation program for seniors<sup>26</sup> and individuals with disabilities. The program is free and provides dial-a-ride and fixed-route transit passes for non-emergency medical appointments, trips to visit families, shopping, and other purposes. Limited free transportation to medical appointments for people with low incomes, seniors, and adults with disabilities wo are unable to use transit is also provided.

People with disabilities and older adults living in assisted living facilities may be eligible for door-through-door transportation to medical appointments via ElderHelp Medi-Rides. This program is intended for individuals who are not able to use transit or dial-a-ride services, and who have no alternative way to travel to medical appointments. Medi-Rides are limited to two rides per month. Individuals must not already be receiving similar services from other agencies like Gold Coast Health Plan.

<sup>&</sup>lt;sup>25</sup> Litter vans are vehicles that have been modified, equipped, and used for the purpose of providing non-emergency medical transportation for passengers with stable medical conditions and who require the use of a litter or gurney.

<sup>&</sup>lt;sup>26</sup> The ElderHelp Transportation program defines seniors as being aged 60 and older.



# Community Involvement & Gaps and Needs Assessment

This chapter draws on conversations key stakeholders and the different agencies who serve them to reveal high-level gaps in Ventura County's transportation system as experienced by the region's older adults, people with disabilities, people with low incomes, veterans, and youth. The gaps and needs identified from community involvement and a review of recent planning initiatives inform the recommended strategies of the Coordinated Plan.

# COMMUNITY INVOLVEMENT & STAKEHOLDER ENGAGEMENT PROCESS

The Project Team engaged with stakeholders, transit agencies, non-profit organizations, and health and human service agencies across Ventura County to understand the access and mobility needs of older adults, people with disabilities, people with low incomes, veterans, and youth. The Project Team conducted outreach between July 2021 and May 2022 using a variety of engagement methods including interviews, affinity group discussions, and surveys, to address potential barriers to public participation.

## CTAC/SSTAC ENGAGEMENT

Core to the coordinated planning effort are the Social Services Transportation Advisory Committee (SSTAC) and the Citizen's Transportation Advisory Committee (CTAC). Across three quarterly meetings, policy partners and organizational representatives from across the county shared their feedback throughout the planning process. Members of the committee represented the following organizations:

- Area Agency on Aging
- Caregivers
- City of Camarillo
- Fillmore

- City of Moorpark
- City of Ojai
- · City of Oxnard
- City of Port Hueneme
- City of Santa Paula
- City of Simi Valley
- City of Thousand Oaks
- City of Ventura
- Mobility Management Partners
- The ARC
- Independent Living Resource Center
- Ventura County Healthcare Agency
- VCTC

The project team engaged with the CTAC/ SSTAC during major project milestones, including the existing conditions analysis, the development of plan goals and findings from the gaps and needs assessment, and preliminary strategies.

# **Identified Gaps & Needs**

- One CTAC/SSTAC member noted the previous plan did not have specific programs and projects, which made it difficult to apply for Section 5310 funding.
- CTAC/SSTAC members identified limited access to technology and the need for interpretation services to assist Spanish-speaking households as major barriers in reaching community members.

 When asked about their vision for transportation in the next five years, the most common response amongst CTAC/SSTAC members was a convenient transportation system. Others also noted interest in a system that has better connections and has more transportation options for people to choose from.

#### **COMMUNITY STAKEHOLDER INTERVIEWS**

Meeting with transit and human service agency transportation providers is critical to understanding existing capacity concerns, operational issues, expansion plans, and short-term goals. As such, one of the initial steps of the engagement process was meeting with local and regional human service providers, nonprofit organizations, and public transit agencies to better understand their services, concerns, and objectives for the Coordinated Plan. The project team met with representatives for hour-long interviews between July to March 2022 (Figure 15). Stakeholders were asked to indicate the level of support received by transportation services in

Ventura County and to share feedback commonly heard from the people they serve regarding their transportation experiences. The project team also requested feedback to help identify potential improvements to the gaps and needs noted from the existing conditions analysis as well as critical markets and locations not currently served.

# **Identified Gaps & Needs**

- Some seniors and individuals with disabilities need additional assistance beyond what is currently offered by some providers. Many participants reported their clients need door-to-door assistance more so than the curb-tocurb assistance currently offered by most dial-a-ride programs.
- Moving seamlessly across the county is a challenge for many. Infrequent service, long wait times, and concerns over safety and reliability deter would-be riders from using public transit for long trips across Ventura.
- Budget constraints and farebox attainment issues continue.

#### FIGURE 15 SUMMARY TABLE OF STAKEHOLDER INTERVIEWS

Agency/Organization	Date of Meeting
Area Agency on Aging	July 23, 2021
Thousand Oaks Transit	July 28, 2021
Senior Concerns	July 29, 2021
The Arc	August 2, 2021
Ventura County Human Services Agency	August 2, 2021
Gold Coast Transit District	August 6, 2021
Mobility Management Partners	August 24, 2021
211	November 4, 2021
Naval Base Ventura County	March 15, 2022

# **AFFINITY GROUP DISCUSSIONS**

To gain a deeper understanding of the mobility and access challenges certain population groups experience while using transit services in Ventura County, the project team organized and facilitated discussions with several affinity groups. The affinity groups primarily consisted of key stakeholders who work closely with seniors, people with disabilities, people with low incomes, youth, and veterans and who did not participate in the initial round of stakeholder interviews. Affinity groups were comprised of staff from non-profit organizations, human and social service agencies, the Point Mugu Naval Base, and ACCESS operators.

Affinity group discussions were held between October 2021 and March 2022 (Figure 16). Due to the ongoing COVID-19 pandemic and local mask guidance limiting in-person engagement activities, four affinity group discussions were held virtually via Microsoft Teams. Only the operator affinity group was held in person at the MV Transit facility in Oxnard following the County's easing of mask

requirements. The project team asked questions to help identify barriers, priorities for future transportation investments, and opportunities to improve regional paratransit or demand response trips.

# Identified Gaps & Needs

- More can be done to improve the dissemination of transit service information. Several organizations noted they regularly receive inquiries regarding the ADA certification process from older adults, people with disabilities, social workers, and family members of those needing dial-a-ride service.
- Traveling to remote parts of Ventura County on transit can be tedious, time consuming, and expensive.
- There is interest in more on-demand options to give people the flexibility to make appointments and travel to where they need to at their own convenience.
- Rightsizing the vehicle and service with the customer's needs makes a difference in their experience.

#### FIGURE 16 SUMMARY TABLE OF AFFINITY GROUP DISCUSSIONS

Affinity Group	Agencies/Organizations	Date(s) of Meetings
Veterans	Gold Coast Veterans Foundation	October 10, 2021
Health and Human Services	MMP, Ventura County HSA, Ventura County Medical Center and Santa Paula Hospitals	October 13, 2021
Education	CSU Channel Islands, Ventura Adult and Continuing Education	November 5, 2021
Family Services & Caregivers	Independent Living Resource Center, Caregivers	March 3, 2022
Transit Operators	MV Transit (operations of GCTD ACCESS)	March 24, 2022

#### **VIRTUAL OFFICE HOURS**

The project team hosted virtual office hours geared towards stakeholders and project partners who are already familiar with the plan and the issues it tackles (e.g., CTAC/SSTAC members, interviewed stakeholders, and affinity group participants). This format gave participants more time to review the content, provide feedback, and ask targeted questions about the preliminary strategies and their prioritization. Participants also had the opportunity to prioritize strategies, suggest new strategies, and submit detailed feedback on strategies.

# Identified Gaps & Needs

- Transit agencies currently pride themselves on providing a robust level of local transit service, and they are looking to VCTC to make leadership and programming decisions which would help support countywide connections and serving the countywide interest. There was concern about whether VCTC would assume costs of additional service or if that responsibility would be passed onto transit agencies.
- The finding that "older and disabled passengers have limited options for additional assistance to the front door of their destination" was reiterated as a key need.

#### **COMMUNITY POP-UP EVENTS**

While stakeholder meetings and the survey allowed for robust participation by organizations with a stake in transportation, the community pop-up events allowed members of the public to understand the outcomes of these stakeholder consensus-building meetings and recommended actions in the Coordinated Plan. The purpose of these pop-up events was to share findings, propose outcomes, solicit input, and get buy-in on strategies and approaches from older adults, people with disabilities, people with low incomes, and people who are unlikely to have access to the highspeed internet necessary for attending a virtual meeting.

The project team attended recurring community events across Ventura County in January and April 2022 (Figure 17). When determining the location for popups, the team factored geographic

diversity to ensure representation from both east and west county, as well as opportunities to engage with multiple communities that are the focus of this plan. Community members had the opportunity to vote for their preferred strategies and to develop new strategies. Results from this interactive activity informed strategy prioritization and the design of programs and policies. The language used to convey strategies were simplified and translated into Spanish.


# **Identified Gaps & Needs**

 People are generally satisfied with their local dial-a-ride service, but there are opportunities for improvement. Several seniors expressed frustrations around indirect routing, scheduling, long wait times, and challenges with fitting their mobility device into the vehicle. Other individuals felt the process for scheduling rides is inflexible and time consuming.

- People are generally satisfied with their local fixed-route transit service but wanted to see improved bus stop and station conditions, including more amenities at bus stops and transit stations, real-time arrival information, benches, and shelters.
- People are unaware of the full range of transportation options offered in Ventura County. Many individuals the
- project team spoke with were unaware of demand-response options and programs for older adults, people with disabilities, and people with low incomes.
- Navigating the different service offerings can be made easier with the presence of a volunteer or travel training.

#### FIGURE 17 SUMMARY TABLE OF COMMUNITY POP-UP EVENTS

<b>Event</b>	Date	Community of Interest
Unmet Transit Needs (Virtual)	January 25, 2022, 12 - 1 p.m.	General public
Ventura College Foundation Weekend Marketplace	April 9, 2022, 7 a.m 1 p.m.	General public
Oxnard Transit Center	April 28, 2022, 7 - 11 a.m.	Fixed-route transit riders, older adults, people with disabilities, and people with low incomes
Simi Valley Senior Center	April 28, 2022, 11:30 a.m 3:30 p.m.	Demand-response transit riders, older adults, and people with disabilities



#### SURVEYS AND OTHER COMMENTARY

With a goal of updating an inventory of existing services and publicizing the Coordinated Plan, the project team developed an online-based survey targeted towards agencies and organizations that provide transportation services to individuals in Ventura County, such as travel training, vouchers, shuttle operations, and fixed-route and demand response services. The survey collected information on service areas, eligibility and intake, hours of operation, fares, funding, and scheduling processes.


Between May to August 2021, a total of 41 respondents completed the survey. The largest share of survey participants represents nonprofit human service

agencies, though a variety of organizations are also represented, including advocacy organizations, public transit agencies, human service agencies, and nonprofit transportation providers.

#### **Identified Gaps & Needs**

When asked about transportation challenges experienced by customers or clients, the highest average ranked responses from the survey include:

- Bus stops are not close enough to residences and/or destinations
- Information on local transit service is not always available or easy to understand
- Important destinations are not served by public transit



#### GAPS AND NEEDS IDENTIFIED IN RECENT PLANNING EFFORTS

The following is a summary of recent plans, studies, and reports completed since the adoption of the previous Coordinated Plan that consider specialized transportation services in Ventura County. In each plan, the relevant strategies specific to transit or demand response service as well as identified needs, gaps, and barriers are listed out for reference.

### TRANSIT INTEGRATION AND EFFICIENCY STUDY (2022)

VCTC's Transit Integration and Efficiency Study (TIES) seeks to examine system efficiencies and opportunities that will most effectively improve passenger experience, reduce operating and capital costs, and better integrate the existing operating systems in Ventura County. The study, which is currently underway, will review and assess assets, finances, technology systems, fixed-route and paratransit services, governance, and existing coordination efforts.

# CONNECT SOCAL: 2020-2045 REGIONAL TRANSPORTATION PLAN/SUSTAINABLE COMMUNITIES STRATEGY (2021)

SCAG's 2020-2045 Regional Transportation Plan proposed a path towards a more mobile and sustainable future for the Southern California region. Its Core Vision "centers on maintaining and better managing the transportation network we have for moving people and goods, while expanding mobility choices by locating housing, jobs, and transit closer together and increasing investment in transit and complete streets."

Goals and strategies related to transit and improved regional connectivity include:

- Increase person and goods movement and travel choices within the transportation system
- Support healthy and equitable communities
- Leverage new transportation technologies and data-driven solutions
- Focus growth near destinations and mobility options

 Increase resources for bus service and close gaps in the fixed guideway system<sup>27</sup>

#### **VENTURA COUNTY 2040 GENERAL PLAN (2020)**

The Ventura County 2040 General Plan is a long-term plan that establishes standards for and guides future development in the county. The plan was developed through extensive community involvement, with input gathered through a variety of methods including workshops, surveys, and presentations.

Relevant transit strategies and opportunities for regional coordination highlighted in the plan include:

- Eliminate gaps in roadways, bikeways, and pedestrian networks by planning for and finding funding to construct improvements to remove barriers, improve system connectivity, and support first- and last-mile access to and from transit (CTM-2.13);
- Collaborate with VCTC, Naval Base Ventura County, and local public transportation regional bus service providers to promote the expansion of safe, convenient, integrated, and cost-effective intercommunity and countywide public transportation and bus service (CTM-2.23);
- Encourage bicycling, walking, public transportation, and other alternative forms of transportation to reduce vehicle miles traveled (VMT), congestion, and greenhouse gas emissions (CTM-4.2);
- Encourage mobility-as-a-service providers to coordinate with public transportation providers to increase the attractiveness of transit through the provision of free or subsidized public transportation and supporting first- and last-mile connections within unincorporated communities (CTM-6.10)

<sup>&</sup>lt;sup>27</sup> The plan calls for investments in transit: \$66.8 billion towards transit capital projects and \$173.9 billion for transit operations and maintenance.

#### **UNMET TRANSIT NEEDS STUDIES**

VCTC conducts Unmet Transit Needs assessments every fiscal year to determine if areas of Ventura County with a population under 100,000 are not being served by transit to meet their daily transportation needs. Areas that fall below that threshold include the Cities of Santa Paula, Fillmore, Moorpark, and Camarillo. The City of Thousand Oaks is also included due to 2018 legislation. According to VCTC's definition of unmet transit need, the threshold for "substantial" community support is 15 requests from the general public and/or 10 requests for dial-a-ride service. Service requests that exceed these thresholds are further evaluated to determine the feasibility for expanding service. VCTC will review and reassess current Unmet Transit Need definitions in 2022.

#### FY 2021/2022 STUDY

The 2021-2022 Unmet Transit Needs Study received 166 comments from 126 respondents. Comments expressing desires for new service in the eligible cities were screened and were determined to not meet the unmet transit need definition and the 15-comment threshold for fixed-route or the 10-comment threshold for dial-a-ride service. Requests for service from Fillmore and Santa Paula to Santa Clarita and between Moorpark and Fillmore, which were not considered an unmet need by this study, did not meet the 15-comment threshold but did the prior year and have been the most requested services for several years. VCTC staff will begin investigating feasibility and planning for potential implementation of these services after countywide service has been restored and the landscape for transit funding becomes clearer.

Additional service requests relevant to the Coordinated Plan include:

- Expand service to multiple Los Angeles County locations
- Expand service and increase operating hours into Santa Barbara County
- Reinstate routes suspended during the Coronavirus pandemic
- Countywide Sunday service
- Since VCTC published the FY 2021/2022 Study, VCTC Intercity reinstated its service to pre-pandemic service levels in August 2021. Service was again reduced in November 2021 as a result of driver shortages and declining ridership.

#### FY 2020/2021 STUDY

Around 500 comments were received from the 2020-2021 Unmet Transit Needs Study. Requests for service to Santa Clarita and between Fillmore and Moorpark met the15-comment threshold but was not reasonable to meet due to the significant projected loss of LTF funds and fare revenue due to the COVID-19 pandemic, as well as not being able to be accommodated with the existing fleet. The most common requests from this study include:

- Service from Fillmore to Santa Clarita and between Moorpark and Fillmore
- Direct service between Fillmore and Oxnard
- Weekend and increased Metrolink service
- Expanded service on the East West Connector
- Later evening service

#### FY 2019/2020 STUDY

Only one request met the 15-comment threshold for the 2019/2020 Study, however, it was deemed not reasonable to meet as it cannot be accommodated with the existing fleet. The request was for service to Santa Clarita. Other common requests include:

- Connections between Fillmore and Moorpark
- Expanded service on the East West Connector (now called Cross County Limited)
- Weekend and increased Metrolink service
- Later or extended service on the Highway 126 route
- Later evening service

### EAST COUNTY REGIONAL TRANSIT PLANNING (2019)

The East County Regional Transit Planning plan highlighted and assessed the challenges transit providers face in east Ventura County and provided a blueprint for moving the region forward. The plan also described existing transit operations within east Ventura County, state legislation and its impacts to transit in the region, and challenges experienced by East County Transit Alliance and area operators.

Identified needs, gaps, and barriers include:

- All five agencies in the area still operate separate local transit services.
- City of Westlake Village and City of Agoura Hills are across the county line which presents challenges for coordination.
- The plan also reviewed the 2018 Local Agency Formation Commission (LAFCo) Municipal Service Review (MSR) Transit Recommendations, which highlighted the following recommendations that promote improved regional coordination:

- Identify one agency as the regional transportation authority to oversee and implement the majority of public transit within the County.
- Encourage cities that are not currently members of the Gold Coast Transit District (GCTD) to request to join, or contract with GCTD.
- Establish a new transit district that would complement the GCTD's service area and provide service within areas not currently served by the GCTD.

### ORIGIN/DESTINATION, TRANSFER, AND CUSTOMER SATISFACTION SURVEYS (2019)

In Spring 2019, VCTC conducted an origin/ destination survey, a transfer survey, and a customer satisfaction survey to better understand travel patterns and behavior, customer perceptions, and demand for public transit service. Strengths and weaknesses identified through the surveys informed strategies for enhancing service and improving mobility for residents, visitors, and employees. The origin/destination survey, which received 1,267 responses, covered 18 routes across six operators: VCTC, GCTD, Thousand Oaks Transit, Simi Valley Transit, Moorpark City Transit, and the Valley Express. VCTC Intercity and Valley Express conducted the customer satisfaction surveys.

Key findings from the surveys include:

- Most use transit to travel between work/ school and home.
- Top origins and destinations include CSU Channel Islands, Ventura College, and Moorpark College.
- The average rider typically walks to the bus stop.
- The majority of transfers were GCTD internal transfers.
- The most preferred service improvement is more frequent service.

#### **VCTC TRANSIT ASSET MANAGEMENT PLAN (2018)**

The VCTC Transit Asset Management (TAM) Plan outlined the policies, processes, and procedures for improving asset management practices. Required for all Federal Transit Administration grantees, the plan assessed the current condition of

capital assets and informed funding priorities over the next four years based on the condition of transit assets. The comprehensive Ventura County Group TAM Plan List of Capital Investments noted the following projects as high priorities (Figure 18).

#### FIGURE 18 VENTURA COUNTY GROUP TAM PLAN LIST OF CAPITAL IMPROVEMENTS (2019-2023)

Year	Project Name	Asset/Asset Class	Cost
2019	VCTC Intercity Vehicle Replacement	Revenue Vehicles	\$2,151,000
	Simi Valley Vehicle Replacement	Revenue Vehicles	\$880,000
	Camarillo Vehicle Replacement	Revenue Vehicles	\$67,725
	TOT Replacement CNG Bus Purchase	Revenue Vehicles	\$2,300,000
	TOT Replacement  Demand Response Purchase	Revenue Vehicles/ Cutaway Buses	\$750,000
2020	Valley Express Vehicle Replacement	Revenue Vehicles	\$807,000
2021	TOT EV Bus Purchase	Revenue Vehicles/Bus	\$2,000,000
2022	Moorpark Vehicle Replacement	Revenue Vehicles	\$1,412,775
	VTS Vehicle Replacement	Revenue Vehicles	\$248,500
	Valley Express Vehicle Replacement	Revenue Vehicles	\$735,000
	HELP of Ojai Vehicle Replacement	Revenue Vehicles	\$64,000



#### SUMMARY OF GAPS AND NEEDS RELATED TO SPECIALIZED PUBLIC TRANSPORTATION

The following section highlights gaps and needs specifically facing Ventura County's vulnerable populations which are not currently being met by the existing mass transportation system. Based on existing conditions research, mapping analysis, and observations from stakeholder engagement, and a review of documents from recent planning efforts, these gaps and needs help shape the Coordinated Plan goals and strategies.

### Trips involving multiple demand-response systems are too complicated.

Seven public agencies provide demandresponse dial-a-ride service in Ventura County and each have their own fares, eligibility requirements, and hours of operation. Adjustments to these policies occur on the timeline of each transit agency. With the additional steps of verifying eligibility and arranging transfers, demand-response service is prone to both longer trip planning and travel times than an equivalent fixed-route service. For example, fares for care assistants accompanying riders differ across providers. Providers also have different standards determining who qualifies for discounted fares. These are among the multiple nuances in the paratransit experience that contribute to perceptions of confusion for new riders as well as existing riders needing to transfer between services to get to other parts of Ventura County.

## Some fixed-route stops still remain difficult to access and unprotected from the elements.

In some locations currently well-served by fixed-route transit, accessing the stop is a

difficult experience for older adults and people with disabilities. Bus stops may lack complete sidewalk networks for safe and direct access and/or shelter from the elements, a problem particular to older adults taking medications that heighten sensitivity to sunlight and heat. The distances people must walk to access a bus stop can also be difficult for seniors. particularly those who are living with an ambulatory disability. If fixed-route transit is less accessible or desirable to passengers who are also certified to ride ADA paratransit, they may regularly opt for using dial-a-ride service for travel, which is usually more expensive to operate on a perpassenger basis than fixed-route transit.

# There is a lack of on-demand transportation options for non-emergency medical transportation trips.

There are few non-emergency medical transportation (NEMT) options for people traveling to and from Ventura to Thousand Oaks or from Ventura County to Los Angeles County, let alone on-demand options. With limited same-day options, people must make reservations at least a day in advance. This can be especially challenging for seniors and people with disabilities experiencing severe illnesses that may require more immediate medical attention. The lack of on-demand options also presents challenges for case workers at healthcare facilities where patients are often discharged on short notice. Healthcare facilities have had some success arranging same-day trips involving vehicles equipped with gurneys and wheelchair ramps through public providers, but more on-demand options and a greater variety in vehicle types tailored to specialized transportation needs are still desired across the county.

#### Older and disabled passengers have limited options for additional assistance to the front door of their destination.

According to several human service agencies and non-profits, seniors and people with disabilities could be better served with demand-response door-through-door or door-to-door service tailored to their specific needs. While many demand-response services are offered by public and private providers in Ventura County, actions like assisting passengers are sometimes made at the discretion of the provider and driver. The challenge of meeting demand for passenger assistance is exacerbated by limitations in the supply of drivers and care workers.

# Cross-county and inter-county travel trips are hard to achieve, especially if outside of the larger population and transit centers.

Coverage and access gaps exist for trips connecting to places outside of Ventura County's population centers. Existing local fixed-route and demand-response service coverage is generally good across the county. However, there are areas where transit propensity is high but are not well-served by transit, such as the unincorporated area on the northern edge of Oxnard, andneighborhoods northwest of Central Ojai.

In addition, cross-county or inter-county trips between Ventura County and neighboring Los Angeles County and Santa Barbara County, specifically paratransit trips, are not always covered. Public transit options from more populated areas to outlying cities or unincorporated parts of the County are limited to a few routes. Some cross-county gaps (like the lack of a direct north-south connection between Moorpark and the Santa Clara valley towns) are due to topographic limitations, while others (like a direct trip from Camarillo to Port Hueneme) are due to jurisdictional silos. Outside of rail and express buses, few options exist for travel to and from Los Angeles County. Available alternatives are mostly reserved for specific trip types, such as non-emergency medical transportation trips, and these can require reservations in advance.

The distribution of specialized services in Ventura County is generally concentrated in highly populated cities such as Ventura, Oxnard, and Thousand Oaks which are also relatively well-served in terms of fixed-route transit coverage. Several K-12 schools in the northern parts of the county as well as major employment centers near Thousand Oaks (like Amazon and other warehouses in the western outskirts) and Port Hueneme (like NAS Point Mugu), however, are not well served by fixed-route transit.

# Goals, Strategies & Implementation

This chapter outlines projects, policies, and programs and services that are eligible for funding through federal funds distributed by VCTC to regional partners, as well as other funds from state and county agencies. Strategies build from recommendations from the previous Coordinated Plan and feedback received from public stakeholder outreach and engagement.

### REVISITING THE FY 16/17 COORDINATED TRANSPORTATION PLAN

The overarching goal for the previous plan update was to enhance the mobility of the target populations: individuals with disabilities, older adults, people with low incomes, and military populations. Extensive stakeholder and public feedback shaped strategies set in the prior plan.

Since 2017, many developments in access and mobility have transpired in the local, state, and national landscape. Some of these have challenged the status quo of public transportation. Major developments include:

- Lifting spending restrictions on certain FTA allocations with the CARES Act
- Additional Section 5310 funds, including just over \$51,000 in apportionments to the Oxnard Urbanized Area through the CRRSAA passed in December 2020
- GCTD and CAT provide direct service between Oxnard and Camarillo
- Creation of the New Wells Road Transfer Area for Seniors and ADA Paratransit
- GCTD launched its Late Night Safe Rides microtransit program, a curb-tocurb service operating from 8:00 p.m. to 11:00 p.m.
- Creation of the grant-funded College Ride Program that allows college students to ride transit for free

 This plan's goals will continue to focus on the needs of target communities while working within the changed transportation landscape.

#### **STRATEGIES**

The prior Coordinated Transportation Plan listed strategies in a single category and ranked against one another to establish prioritization for implementation. The implementation of some ongoing strategies may be delayed, postponed, or cancelled due to the unexpected impacts of the COVID-19 pandemic. Publicly available information on strategies with an 'incomplete' status is not available and progress to date remains uncertain at the time of this writing.

As of 2021, VCTC and project partners have successfully implemented multiple strategies from the prior plan, including the establishment of a 211 One-Call/One-Click trip planning resource and a travel training program through Mobility Management Partners. Figure 19 provides a summary of strategies from the 2017 plan and the status or example of implementation actions taken as of 2021.

#### FIGURE 19 2017 COORDINATED TRANSPORTATION PLAN STRATEGIES STATUS SUMMARY

2017 Coordinated Transportation Plan Strategy	Priority from 2017 Planning Process	Status and/or Example of Implementation as of 2021	
Information Gap			
One-Call/One-Click with trip planning for demand response service, e.g., 211VetLink.org	Very High	Complete – 211Ride.org now live	
Links to all transit services on each public operators' website	Very High	CAT, Ojai Trolley, VCTC have most links and GCTD and SVT are mostly complete	
Interactive countywide web-based map showing routes	High	Regional map is complete and live	
Capacity building of human ser	vice transportati	on programs to fill gaps	
Develop and support public transit and human service collaboratives and education	Very High	Ongoing	
Support continued specialized transportation projects: taxi voucher, volunteer driver, etc.	Very High	Ongoing	
Promote traditional human service transportation, vehicle-based projects	Medium	Ongoing	
Annual mobility summit	Medium	Incomplete	
Fixed route schedule of	coordination and	l service levels	
Travel training and education across all populations	Very High	MMP Travel Training program received 5310 funding, however, it has been discontinued due to limited funding. Other transit agencies offer travel training from time to time.	
Increased transit service levels	High	Many providers reduced service due to the COVID-19 pandemic, however, Gold Coast Transit District increased frequency on core routes and extended service hours as of July 2021. Valley Express is operating at pre-pandemic service levels. While VCTC has reimplemented most of its service, service levels for some routes remain limited due to driver shortages.	
Schedule Coordination Study	High	Operator coordination included as part of Transit Integration and Efficiency Study (TIES)	
Countywide Long Range Transit Plan	Medium	Comprehensive Transportation Plan underway and Short-Range Transit Plan (SRTP) scheduled for 2022	
Schedule coordination standards	Medium	Can be included as part of SRTP	

2017 Coordinated Transportation Plan Strategy	Priority from 2017 Planning Process	Status and/or Example of Implementation as of 2021
Trans	it Affordability	
Promote existing discounted fare policies for target populations	Very High	Operators, agencies, and non-profits promote their own discounted fares.
Continue to pursue funding alternatives to maintain/reduce fares	High	VCAAA's ElderHelp Transportation program received 5310 funding that provides tickets to transportation services to people with disabilities and seniors (60+)
Facilitate/streamline procedures for human service agency bulk bus pass purchases	Medium	Incomplete
Explore potential for discounted intra-county Metrolink trips	Medium	Not currently feasible due to COVID-19 revenue reductions
Capital and Int	frastructure Inve	stment
Prepare a capital funding plan to improve transit facilities	High	Will be included in SRTP
Identify substandard bus stops and develop bus stop improvement capital plan and implementation	High	City of Oxnard's 2019-2024 Capital Improvement Program includes bus stop enhancements and new bus stops at multiple locations along Route 23. <sup>28</sup> City of Thousand Oaks' FY21-23 budget allocates \$400,000 for citywide bus shelter enhancements. <sup>29</sup> GCTD has a bus stop inventory and completed a draft Bus Stop Improvement Plan as of June 2022. <sup>30</sup>
Continued accessible vehicle procurement for demand response program	High	Ongoing
Promote "share the road" policies for bicyclists and pedestrians and bike-and-bus programs to enhance safety, promote bike use	Medium	The SCAG implemented the Go Human campaign with the goal of encouraging people to walk/bike and reduce traffic collisions.
Promote street improvement countermeasures to improve pedestrian/bike safety	Medium	Ongoing

<sup>&</sup>lt;sup>28</sup> City of Oxnard. Preserving the City's Assets 2019-2024 City of Oxnard Five Year Capital Improvement Program. 2019. Accessed via https://www.oxnard.org/wp-content/uploads/2019/04/CIP.pdf

<sup>&</sup>lt;sup>29</sup> City of Thousand Oaks. Capital Improvement Program Budget FY2021-22 & 2022-2023. Accessed via https://www.toaks.org/home/showpublisheddocument?id=35892

<sup>&</sup>lt;sup>30</sup> Gold Coast Transit District, Bus Stop Improvement Plan DRAFT, June 2022. Accessed via https://www.gctd.org/wp-content/uploads/2022/07/DRAFT-Bus-Stop-Improvement-Plan-June-2022.pdf

#### FIGURE 19 2017 COORDINATED TRANSPORTATION PLAN STRATEGIES STATUS SUMMARY (CONTINUED)

2017 Coordinated Transportation Plan Strategy	Priority from 2017 Planning Process	Status and/or Example of Implementation as of 2021
Dial-a-Ride	Service Coordina	ntion
Interactive web-based map showing service areas and connections	Very High	Incomplete
Standardized hours and days of service; alternatively, documenting where core service policies differ across transit systems	Medium	Reviewed as part of TIES
Inter-County shuttle/demand response non- emergency medical transportation (NEMT) service to LA County destinations	Medium	Connective service from East County's dial-a-ride to LA County received 5310 funding
Improved reliability of demand responsive services—technology projects and additional revenue hours	Medium	Some agencies transitioned to Ecolane scheduling software while others, like Valley Express, still use TripSpark. This transition has helped improve service in some areas, but the strategy is still a work in progress.

### PROPOSED COORDINATED TRANSPORTATION PLAN GOALS

The development of this plan's recommendations stem from multiple key goals, which were informed by stakeholder engagement throughout the planning process. Proposed goals of this plan are shown below:

**Goal 1:** Enhance mobility of key communities (e.g., individuals with disabilities, seniors, people with low incomes, and veterans)

**Goal 2:** Improve connections and access to transit and services

**Goal 3:** Expand transportation options

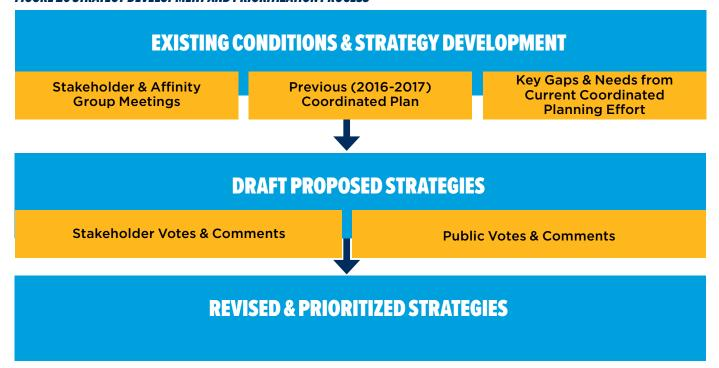
Goal 4: Prioritize convenience

#### **INTRODUCTION TO STRATEGIES**

#### STRATEGY DEVELOPMENT PROCESS

A defined process for the development, drafting, revision, and prioritization of strategies helps ensure that the Coordinated Plan Update is a locally developed plan as required by Section 5310. This process, shown in Figure 20, builds directly from community involvement (including both stakeholders and public), as well as key gaps and needs identified by the project team. Additional details on strategy development and strategy prioritization processes can be found in the Appendix.

#### FIGURE 20 STRATEGY DEVELOPMENT AND PRIORITIZATION PROCESS



#### IMPLEMENTATION GUIDANCE

Stakeholders engaged throughout the planning process, which includes public transit agencies, non-profit organizations, and health and human service agencies, were asked to provide high-level assessments pertaining to costeffectiveness, ridership, equity, and implementation feasibility for each strategy. A ranking of each strategy's composite score based on costeffectiveness, ridership, and equity was combined with another ranking based on the total number of votes given by the general public across multiple pop-up meetings. The resulting combined ranking was used to categorize strategies into "High Priority" and "Medium Priority" tiers.

Several Medium Priority strategies, including the One-Seat Demand Response strategy, are more challenging to implement than others but are expected to have a greater impact in promoting social

equity. VCTC should consider pushing forward near-term, actionable steps to begin the implementation process for these strategies and any others with implementation timelines anticipated to extend beyond the life of this Coordinated Plan.

High Priority – To begin meeting the identified gaps and needs, VCTC should consider prioritizing these basic investments and programs in coordination with local and regional stakeholders. These are strategies which rose to the top based on enthusiasm and support from stakeholders and the public.

Medium Priority - The impacts of these strategies are also consequential, but they are not the highest priority. Although the full rollout of these strategies may occur later in the 5-year timeframe, some Medium Priority strategies may benefit from initial steps taken in the short term.

A summary of Coordinated Plan Strategies, rank ordered and organized by prioritization tier, is included below (Figure 21). Should conditions change between the adoption of this Coordinated Plan and the next plan update, VCTC may reengage with stakeholder groups and the appropriate implementation partners to elevate Medium Priority strategies, such as the

One-Seat Demand-Response strategy, which received community support. Changing conditions can include the availability of new funding sources; expansion of staff capacity; the addition of stakeholder organizations; or the adoption of plans that include similar recommendations or strategies.

#### FIGURE 21 COORDINATED PLAN STRATEGIES RANK ORDERED AND ORGANIZED BY CATEGORY

Strategy	Priority	Category	Level of Implementation Effort
Document Accessibility of All Stations and Stops Countywide	High	Infrastructure	Medium
Continue Standardizing and Regularly Updating User Information on Existing Countywide Transportation Programs and Services	High	Policies	Medium
Continue Procuring Wheelchair-Accessible Vehicles	High	Infrastructure	Medium
Consolidate All ADA Paratransit Eligible Processes and Rider Databases	High	Policies	Medium
Expand Travel Training	High	Programs/Services	Medium
Pilot On-Demand Medical Rides	Medium	Programs/Services	Medium
Study Reduced/Free Fare Programs	Medium	Programs/Services	Low
Implement Volunteer Driver Programs	Medium	Programs/Services	Low
One-Seat Demand-Response	Medium	Programs/Services	High
Feeder Services to Existing Regional and Inter-County Transit Hubs	Medium	Programs/Services	High

#### WHAT IS A CTSA?

In 1979, the California Social Services Transportation Improvement Act was passed with the intention that each county establish a Consolidated Transportation Services Agency (CTSA) to foster coordination among the many programs serving the transportation needs of underserved populations. CTSAs are charged with promoting shared resources, minimizing duplicative public transportation services, and expanding services. CTSAs can also take on the full administrative and operational consolidation of transportation providers and provide technical assistance to support individual operators and human service agencies.

VCTC is Ventura County's designated CTSA and is responsible for coordinating programs serving the transportation needs of seniors, persons with disabilities, and other historically transit-dependent populations. VCTC will be a key stakeholder in the evolution of a CTSA serving Ventura County if it is desired to implement any of the identified strategies through a CTSA.

#### **DETAILED PROFILES OF PLAN STRATEGIES**

**Document Accessibility of All Transit Stops and Stations Countywide** (High Priority Infrastructure Strategy)

#### Overview

Accessing and waiting at the bus stop is a critical step along the transit riders' journey. A good bus stop is universally accessible, within walking distance, and offers protection from the elements. Someone walking to a stop should be able to identify what stops are served and when. These elements create an experience that is not only safer for regular fixed-route transit riders, but also has implications for more efficient transit operations. If more paratransit/dial-a-ride riders can safely access cost-effective fixed-route services, there will be less strain on local and regional paratransit/dial-a-ride options.

Transit agencies, educational practitioners, and committee members identified fixedroute stops that remain difficult to access and unprotected from the elements as a key need in Ventura County. Bus stop upgrades have been an ongoing challenge, as evidenced by the 2016-17 Coordinated Plan's high-priority strategy to "identify substandard bus stops and develop bus stop improvement capital plan and implementation." Potential solutions appear siloed. Municipalities have authority over their streets and sidewalks and each transit agency has its own bus stop standards. However, leadership at the county level can approach this issue holistically and equitably. VCTC can also reference numerous guides across the country to establish standards for the universal design and efficient placement of bus stops.

#### **Short-Term Implementation Steps**

- Build partnerships with representatives of all municipalities and transit agencies responsible for bus stop installation and maintenance to share full existing data on stop locations and amenities.
- Encourage participation from Caltrans
   District 7 representatives and identify
   opportunities to elevate Caltrans
   Complete Streets policies for bus stops
   located along State Routes where
   appropriate.
- Develop countywide survey of all transit facilities and bus stops, including pedestrian access and other common standards.
- Create project and priority list using updated standards based on qualitative and quantitative standards such as land uses served, population within walking distance, current ridership, and proximity to essential services (e.g., government, schools, healthcare, grocery stores).

#### **Long-Term Implementation Steps**

If future dedicated funding streams are made available to the county, consider a competitive grant program for transit agencies to request financing for capital improvements at high ridership stops.

#### **Potential Challenges**

The responsibility for bus shelter and street furniture maintenance and improvements within some municipalities may be beholden to existing contracts. In future solicitations, cities should prioritize regular maintenance and rider safety. VCTC is most suitable for leading the development of this database as a countywide entity, however, transit agencies and localities would still need to participate by providing the full extent of their existing bus stop data, and reporting changes to each stop as conditions change.

#### **IMPLEMENTATION SUMMARY**

Goals Addressed	1, 2, and 4
Estimated Cost	Low
Ridership Potential	High
Social Equity Potential	High
Level of Effort	Medium
Responsible Organizations	County transportation commission, public transit agencies, municipal governments, major employers / institutions

#### **Precedent**

The <u>Toolkit for the Assessment of Bus Stop Accessibility and Safety</u> is a national resource developed by Easter Seals Project ACTION which includes examples of guidelines, terminology, and a comprehensive checklist for assessing each bus stop. Notably, the toolkit has been field-tested in cooperation with at least three California bus transit agencies (AC Transit, Marin Transit, and SunLine).

The Orange County Transportation Authority's (OCTA) Safe Transit Stops (Project W) program is dedicated to funding improvements and adding amenities at the busiest stops across Orange County. Municipalities are informed which stops are eligible (based on whether a stop is in the top 100 of weekday ridership) and are asked to submit stopspecific requests, estimates, and designs for OCTA review and approval. Grants are funded by the Measure M countywide sales tax fund.

Continue Standardizing and Regularly Updating Information on Existing Countywide
Transportation Programs and Services
(High Priority Policy Strategy)

#### Overview

A key need highlighted from the existing conditions analysis pertains to the complexity of taking trips involving multiple services and locations. Part of this difficulty is attributed to limited user and broker awareness of all the available transit-supportive programs and services throughout Ventura County, as well as the numerous operators providing transit. A step towards greater awareness is ensuring all information related to transportation options is provided to a single, centralized source.

211 and Mobility Management Partners also suggested streamlining the process of gathering and sharing information.

Although 211Ride currently offers online and phone-based trip planning for Ventura County users, the organizational focus is on meeting other critical human service needs—transportation makes up a relatively small amount of 211 calls. Additionally, with multiple providers operating in Ventura County, it is crucial to establish standards for when transportation information is regularly updated.

#### **Short-Term Implementation Steps**

Develop "Countywide Access Mobility Guide" — a clearinghouse directory of all specialized and fixed-route providers, along with existing fare policies and discount programs. Online versions of this guide should be prioritized, with easily identifiable links and messaging for target populations (including translated and ADA-compliant content), and links/integration into the home page of every transit agency web site and app.

- The guide should be publicized to travel trainers, social workers, senior centers, human services, and possibly offer a printed version.
- Require a mobility manager, specialist, planner, paid intern, or partnering organization to update the "Access Mobility Guide" on an annual basis.
- The database can also be used to help identify countywide core service hours in support of future Transit Integration and Efficiency Study (TIES) recommendations and implementation efforts.
- Additional concepts which could improve the user experience with transit information (but may require more coordination and leadership from other agencies) include real-time location data of paratransit vehicles and memoranda of understanding amongst all transit agencies to commit to crosscompatible scheduling software.

#### **Long-Term Implementation Steps**

- Continue working with operators to streamline and coordinate policies.
- Continue monitoring resource usage and program awareness through user surveys.

#### **Potential Challenges**

The ongoing rollout of potential solutions from the TIES may occur on a different timeline from the Coordinated Plan. And although printed versions of a guide are inherently more useful to people with limited to no technology access, there is a risk of limited return on investment. Printed guides cannot be easily updated without a full replacement copy, which means it could become outdated the moment that one of the multiple transit agencies within Ventura County changes its schedules, fares, policies, or service offerings.

#### **IMPLEMENTATION SUMMARY**

Goals Addressed	1 and 4
Estimated Cost	Low
Ridership Potential	Medium
Social Equity Potential	Medium
Level of Effort	Medium
Responsible Organizations	County transportation commission, public transit agencies, municipal governments, major employers / institutions

#### **Precedent**

The Arizona Transportation Resource Finder is a secure website designed to help older adults find information on transportation services. Visitors to the site are prompted to identify their service area, the type of transportation service needed, and their disability status or other accessibility needs (if applicable). Search results produce a list of government, non-profit, and private transportation providers and their contact information. Providers needing to add or update their information can submit a form on the same website. 211Ride is similar to this resource, and they have been successful at keeping information up to date.

# Continue Procuring Wheelchair-Accessible Vehicles (High Priority Infrastructure Strategy)

#### **Overview**

This recommendation was designated as a "high" priority strategy for the 2016-17 Coordinated Plan. Multiple non-profit and human service agencies also suggested this strategy during stakeholder engagement. Specifically, some transit operators shared concerns that some recently purchased smaller vehicles were not necessarily accommodating all mobility devices. Vehicles funded by Section 5310 must be provided to seniors and individuals with disabilities though not every vehicle needs to be wheelchair accessible. This minimum requirement does not address universal design needs or passenger comfort if using certain mobility devices.

Additional factors must also be considered when justifying costly vehicle acquisitions. For organizations receiving public funds or partnering with VCTC to provide supplemental transit service, there will need to be measures in place to ensure applicants have first attempted to coordinate with an existing transportation provider that has a fleet with available WAVs.

#### **Short-Term Implementation Steps**

- All agencies identify capital replacement needs.
- Newly purchased transit vehicle purchases would, at a minimum, be compliant with ADA, but steps would be taken to ensure vehicle purchases are worthwhile and necessary. Applicants for new vehicles would need to demonstrate

- due diligence in coordinating and pooling with other transportation providers within the county and adjacent communities.
- Applicants may also want to verify the vehicles can easily fit the range of mobility devices currently used by riders. An informal survey of DAR riders on vehicle options may be necessary.
- Operators of all WAVs should be trained in best practices for securing mobility devices. This training could be a condition for vehicle applicants.

#### **Long-Term Implementation Steps**

Additional, though optional, considerations for the next five years include:

- Vehicle seating configurations with the 6-foot social distancing standard established as a preventative measure during the COVID-19 pandemic (or protective guards and multiple separate airflows within smaller vehicles)
- Supportive infrastructure and policy for zero-emission vehicles (such as charging stations and implementation plans) to work towards compliance with the 2040 Innovative Clean Transit (ICT) requirement of all agencies set by the California Air Resources Board (CARB)

#### **Potential Challenges**

Several agencies might explore jointly purchasing multiple vehicles to save time, resources, and funding. Joint purchases should follow the latest ICT guidance. Small transit agencies in California, which are expected to submit a rollout plan for zero-emission fleets may also wish to consult the summary of large transit agency rollout plans provided by CALSTART.

#### Consolidate All ADA Paratransit Eligibility Policies and Rider Databases (High Priority Policy Strategy)

#### Overview

VCTC contracts with the non-profit agency Mobility Management Partners (MMP) to facilitate the ADA certification process. All operators utilize a paper application process where the applicant does not have to participate in an on-site personal evaluation but instead, relies on a medical professional to document the disability and the applicant's ability to ride transit. ADA certification results are updated and maintained in a centralized database managed by MMP. Designated personnel from each transit agency can access ADA eligibility information from this database, however, transit agencies have come to rely on MMP-generated rider profiles that are shared via email. Although this process has been effective in reducing communication gaps between MMP and local operators. more can be done to streamline information. exchange between databases and scheduling platforms.

Discrepancies between the county's multiple dial-a-ride systems include:

- Riders navigating a variety of policies (e.g., different age thresholds to be eligible for senior discounts, ADA qualifiers, transfer policies) for both DAR and fixed-route service across multiple transit systems within the County,
- Riders, particularly those traveling across systems, having to coordinate with multiple agencies to have their ADA certification shared across operators (rider profiles are only shared with the rider's home-based operator),
- Riders booking through individual providers instead of a countywide system,

- Separate databases of certified riders due to the use of three scheduling systems (Trapeze, Ecolane, Roadsoft) across all DAR providers,
- Different eligibility requirements for DAR (e.g., age thresholds and ADA qualifiers)

Reconciling these discrepancies can help reduce rider confusion while improving overall customer satisfaction.

Implementation may depend on VCTC's leadership and/or a mobility manager operating at the county level.

This strategy aims to address a key issue raised by multiple stakeholders, which is that trips involving multiple demand-response systems are too complicated. Several health and human service agencies, including the ARC, 211, Area Agency on Aging, and MMP also suggested streamlining eligibility policies and rider databases.

#### **Short-Term Implementation Steps**

- Promote the existing ADA certification process across all agencies and communities serving the county. Establish common terms and definitions to simplify ADA paratransit service for riders.
- Encourage the use of the MMP database for confirming rider eligibility status by conducting outreach and provide training to designated personnel from local transit agencies
- Share database access along with a recurring deadline for the rider database to be updated – to all providers.
- Work with operators to streamline and coordinate policies as necessary. Identify timelines and opportunities for joint procurement processes between transit agencies.
- If agencies continue having different fare policies, use the database to regularly remind certified riders of current fares depending on the trip and/or provider.

#### **Long-Term Implementation Steps**

- Consider increasing the frequency of routine check-ins (currently every three years) to see if rider's disability or mobility device has changed and update the database accordingly.
- Study options for rolling out uniform countywide fare media to all eligible riders. If all paratransit riders use the same fare media (VCbuspass), data could be harnessed to understand where paratransit and travel training needs exist throughout the county.
- Integrate MMP database with local operator databases and scheduling platforms to streamline database updates
- Identify opportunities to standardize rider policies across systems, including age thresholds, discount program

- eligibility, and user-specific passes
- Consider coordinating with all agencies for other unified rider policies, such as reservations, late cancellations, noshows, and suspensions.

#### **Potential Challenges**

The ongoing rollout of potential solutions from the TIES may occur on a different timeline from the Coordinated Plan.
Additionally, current DAR riders who are not ADA certified (e.g., older adults) will need access to other transit options if they are left out from the streamlining of future ADA paratransit policies.

#### **IMPLEMENTATION SUMMARY**

Goals Addressed	2 and 4
Estimated Cost	Low
Ridership Potential	Low
Social Equity Potential	Medium
Level of Effort	Medium
Responsible Organizations	County transportation commission and public transit agencies

#### Precedent

Public transportation services in the Phoenix metropolitan region are operated through a combination of regional and local services. This structure reflects local taxing history, where following approval of a regional transportation and transit tax, several municipalities passed local taxes. A regional tax ultimately passed, which led to Valley Metro, a regional transportation service provider. Recognizing the opportunities to address fragmented service delivery and a confusing system,

the region agreed on common elements of service delivery, including delivery of ADA paratransit services. Valley Metro evaluated, designed, and then implemented regionally consistent policies and used joint technical committees to support interagency coordination on regional issues that covered capital investments, funding, marketing, and service planning. Valley Metro eventually adopted regional service standards and integrated fare systems to promote consistency across the system and to improve the customer experience.

### **Expand Travel Training** (High Priority Program and Service Strategy)

#### Overview

Travel training programs are designed to teach older adults, people with disabilities, caregivers, youth, veterans, and/or lowincome populations to travel safely and independently on the range of transit services available within a given area. Training may include information on communicating with drivers, how to use relevant mobile apps and websites, and an overview of eligibility requirements for different services. Some guided trainings which can occur over the course of a transit ride - can help dispel misconceptions and concerns about public transportation services and build confidence in using the system in the future.

The recommendation to expand travel training builds off the 2016-2017 Coordinated Plan's recommendation for "travel training" and education across all populations," which was deemed a "Very High" priority. Although the 5310-supported travel training program has since been discontinued, many people who live, work, and visit Ventura County continue to lack a full understanding of all their transportation options. Expanding travel training was also suggested by multiple stakeholders, including 211, Thousand Oaks Transit, Gold Coast Transit District, and Mobility Management Partners. There was an added emphasis on ensuring travel trainings reach typically underrepresented demographics, such as non-English speakers. Although travel training at the countywide scale has occurred in the past and was suspended, it was a crucial opportunity for people transitioning out of car use.

#### **Short-Term Implementation Steps**

- A standardized module for organizations and agencies to register training sessions and report attendee demographics back to VCTC will be important for performance measurements.
- Travel training should be expanded to focus on youth, families, and caregivers, especially those with or tending to individuals with special needs, and people who speak languages other than English and trainers of similar demographics must also be recruited. This would maximize the potential social equity of this strategy.
- Training may also include assistance with utilizing the VCbuspass system, but it will also be important to focus on the needs and media preferences of people who lack access to smartphones and highspeed internet.
- Additional human services and adult education programs could host and provide training sessions and use these sessions to distribute free passes to students who currently lack access.

#### **Long-Term Implementation Steps**

 Develop a "train the trainer" curriculum in coordination with existing transit ambassadors to extend the work of travel trainers to other mobile sites.

#### **Potential Challenges**

It may be difficult to develop meaningful metrics to measure the impact of how travel training directly translates into increased fixed-route ridership. Further metrics and research may need to be studied to effectively develop such performance measures. There may also be limitations to

the extent that education is accepted and accessible to target audiences. For example, some older adults may not want to learn technology and they may not be able to afford the necessary hardware. Also, some people may not have positive associations with transit.

#### **IMPLEMENTATION SUMMARY**

Goals Addressed	1 and 2
Estimated Cost	Low
Ridership Potential	High
Social Equity Potential	High
Level of Effort	Medium
Responsible Organizations	County transportation commission, consolidated transportation services agency, public transit services, human service agencies

#### **Precedent**

Nationwide research on effective mobility management and travel training programs is documented in the TCRP Report 168 – Travel Training for Older Adults.

Based in Boulder County, Colorado, the Mobility for All program has developed a variety of approaches to getting people educated and comfortable with the multiple available transit options, including:

- Family game nights using transit infographics in the style of popular Lotería, hosted by businesses in predominantly Spanish-speaking communities
- Specialized education on accessing and using mobile apps related to transportation
- Programs specifically for empowering volunteer ambassadors (e.g., "train the trainer")

#### **Pilot On-Demand Medical Rides Program** (Medium Priority Program and Service Strategy)

#### **Overview**

Medical appointments are a significant destination for many transit riders with special needs. As activity across the country slowed during the early months of the COVID-19 pandemic, there were still people who needed to ride transit outside of the house not for work, rather for essential time-sensitive purposes, such as kidney dialysis. Not every specialty care is within a short trip for people living throughout Ventura County. Many outpatient clinics are located within the Gold Coast Transit District service area, and some patients may need to go to Los Angeles County. In Ventura County today, dedicated transportation with physical assistance to such sites require advanced reservations, which prevents many individuals from accepting appointments that come up on short notice.

A pilot medical rides program would be a step towards meeting multiple needs, including the lack of on-demand transportation options for non-emergency medical transportation trips and the limited options older adults have for additional assistance to the front door of their destination. The strategy was also suggested in meetings with Area Agency on Aging, along with groups centered around caregivers, human services, and veterans. In pop-up meetings with community members, the possibility of on-demand medical rides stood out as a unique opportunity that would improve the potential conveniences of aging in place. For many, an on-demand medical pilot was more popular than several highpriority strategies.

#### **Short-Term Implementation Steps**

 Confirm partners behind such a pilot program and necessary funding needs.
 The Area Agency on Aging (AAA) would be a potential provider for mass taxi/ gurney transportation services for their senior and disability population, but there is a shortage of funding to do so.

#### **Long-Term Implementation Steps**

- An eligibility group (e.g., older adults, people with disabilities) would be established, with single trip tickets/ vouchers given to patients upon discharge. These vouchers/tickets could also utilize the VCbuspass system.
- Tickets/vouchers would then be accepted by taxi and other demandresponse providers. Voucher transportation could also be provided electronically through rides brokered by healthcare providers through a partnership transportation network company (TNC).
- In addition to inquiring about transportation needs, healthcare providers should also learn about digital literacy and home internet connections for individual patients. If possible, online telehealth appointments can continue be suggested for certain medical appointments and needs, and it will also help reduce the expenses and time spent on travel.

#### **Potential Challenges**

This strategy may be affected by ongoing driver labor supply challenges. The cost implications may also be affected by the need for specialized vehicles and staff.

#### **IMPLEMENTATION SUMMARY**

Goals Addressed	1, 2, 3, and 4
Estimated Cost	High
Ridership Potential	Low
Social Equity Potential	High
Level of Effort	Medium
Responsible Organizations	County transportation commission, consolidated transportation services agency, public transit agencies, human service agencies, and major employers / institutions

#### **Precedent**

In recent years, TNCs have begun providing an alternative to the traditional nonemergency medical transportation (NEMT) offered by taxis and ambulance services under contract. Both Lyft and Uber, for example, now offer on-demand medical transportation services. On Lyft's website, the company operates under the premise of improving access to healthcare: "Reduce no-shows and provide more patients with care by offering them roundtrip rides eliminating transportation barriers." One of the earliest pilot partnerships was between the Denver Health Foundation and Lyft in 2016. Through this program, which continues today, Denver area hospital employees may order Lyft rides for patients needing transportation from their home, as well as immediately upon their discharge. According to a profile by the American Hospital Association, this program "is a great benefit to patients for whom English is a second language. Navigating public transportation for these patients can be especially challenging and getting a ride from the clinic to their homes removes that stress."

In 2017, residents of rural communities in and around Blythe, California began riding a new bus route to Coachella Valley medical facilities over 100 miles away. This lifeline connection began as a pilot funded through the FTA's Rides to Wellness demonstration grant program. In addition to a local funding match, there was in-kind support for a mobility manager position from the local transit agency and hospital. During the 18-month pilot, the Blythe Wellness Express (BWE) was reported to be the only way for many participants including those with health insurance — to access healthcare. Of the pilot participants with available health statuses, 45% reported an improvement in their personal health. The Riverside County Executive Office Air Quality program was able to provide bridge funding to carry the program beyond its initial pilot stage. Today, the Riverside County Transportation Commission (RCTC) continues to fund the BWE, which offers service to the general public three days per week.

#### Study Reduced / Free Fare Programs (Medium Priority Policy Strategy)

#### Overview

Like many coastal California areas, Ventura County is facing an ongoing challenge related to rising housing costs and increasing costs of living. During the COVID-19 pandemic, fare collection across many transit providers was suspended. Although travel demand was understandably diminished, the free fares were a benefit for many riders who have always continued to depend on transit for meeting their essential needs, such as employment and medical appointments. Paid fares support transit operations, but as a public service, transit does not exclusively depend on the farebox for balancing its budget. There may be opportunities, during this time of continued income inequality and returning traffic congestion, to understand the options for making reduced or free fare payments a permanent fixture throughout Ventura County.

The recommendation to study reduced or free fare programs builds off the 2017 Coordinated Plan's recommendation to "Continue to pursue funding alternatives to maintain/reduce fares" which was deemed a "High" priority. Multiple stakeholders, including Thousand Oaks Transit and attendees of the veterans affinity group meeting, also suggested the idea of studying reduced and free fares. Caregivers noted that "some seniors we serve have a hard time even paying the \$3 each way fare." However, there was relatively less enthusiasm for this strategy when shared with the general public, as it did not score in the top half of strategies.

#### **Short-Term Implementation Steps**

- Document and confirm all existing discounted/free fare policies across all agencies serving Ventura County.
- Promote existing discounted fare policies to target populations.
- Coordinate with social service agencies serving eligible populations to provide free/reduced fare media products for both fixed-route and demand-response services.

#### **Long-Term Implementation Steps**

- Working with local transit agencies, study the possibility of free local service.
- When any new fare policies are enacted, continue monitoring performance of transit, with a focus on ridership, but also dwell time at stops and overall travel time.

#### **Potential Challenges**

Free transit carries the potential for more regular riders. With bus transit operations and frequency already strained by current limitations in the supply of drivers, some vehicles may become overcrowded to the detriment of the overall transit rider experience. Rolling out a reduced or free fare policy only for qualifying individuals would also incur additional costs, such as administrative processing and fraud protection. Furthermore, piloting free transit for a limited amount of time may deter ridership over the long run, leading to rider disappointment and mistrust. Therefore, it is important to secure a reliable and consistent source of funding to offset lost revenue.

#### **IMPLEMENTATION SUMMARY**

Goals Addressed	1 and 4
Estimated Cost	Medium
Ridership Potential	High
Social Equity Potential	High
Level of Effort	Low
Responsible Organizations	County transportation commission and public transit agencies

#### **Precedent**

In January 2020, the University of California released a study on existing free or reduced transit fare programs in the state. Recommendations for future programs included simplified eligibility requirements

In LA County, LA Metro and other agencies participate in the LIFE (or Low-Income Fare is Easy) fare discount program, which reduces the cost of public transportation

for individuals with low incomes. For participating agencies, the program provides discounts to riders purchasing monthly and weekly passes, or 20 free rides. To apply, individuals can self-certify that they meet income requirements (ranging from \$41,400 or less for a one-person household to \$68,600 or less for a six-person household). Applications can be submitted online, by mail, or by dropping off in-person at select locations.

#### Implement Volunteer Driver Programs (Medium Priority Program and Service Strategy)

#### Overview

Volunteer driver programs connect riders to a network of volunteers that provide oneway, round-trip, and multi-stop rides. The cost of participation in these programs can be provided free of charge, on a donation basis, through membership dues, or at a minimal cost. VCTC — or a partnering non-profit organization — may also seek to assist sponsoring mileage reimbursements for volunteer drivers.

Volunteer drivers typically use their own vehicle, but insurance is provided by the program sponsor. Some volunteer driver programs may also have an escort component where volunteers accompany riders with mobility devices on paratransit services, when they are unable to travel in a private vehicle.

As pandemic recovery continues, an option like volunteer driving may be more palatable to previously cautious riders. Additionally, volunteer driver programs can provide a needed transportation alternative to existing options in Ventura County.

In the 2016-2017 Coordinated Plan, the recommendation to "Support continued specialized transportation projects: taxi voucher, volunteer driver, etc." was listed as a very high priority. The current Coordinated Plan notes that "cross-county and intercounty travel trips are hard to achieve, especially if outside of the larger population and transit centers," and volunteer drivers may help fill this observed need. The idea of implementing volunteer drivers/carpoolers programs was also suggested in meetings with The Arc and individuals working at the

Naval Base. Finally, this recommendation was supported by members of the public — particularly at the Simi Valley Senior Center. There, individuals expressed a need for more flexibility to reach destinations beyond the timing and scheduling limitations of current services.

#### **Short-Term Implementation Steps**

- Speak with representatives of California county transportation commissions about their experiences and suggestions in programming and establishing a volunteer driver reimbursement program.
- Identify key personnel tasked with the establishment and functioning of a volunteer driver program.
- Engage with MMP to understand lessons learned and identify strategies to create a sustainable program from their experiences operating a Volunteer Driver Program supported by Section 5310 funding.

#### **Long-Term Implementation Steps**

- Identify partnering agencies to assist in recruiting volunteer drivers for a pilot program. Identify existing staff to help provide initial rides or to fill gaps when volunteers are unavailable.
- Establishing an appropriate driver screening process, along with an effective training and orientation system.
- Secure insurance for volunteer drivers.
- Set up an online platform to facilitate.
   Market the program, targeting special
   needs groups along with communities
   underserved by the existing transit
   network.

#### **Potential Challenges**

It is essential that volunteer drivers follow all necessary procedures to safely transport riders (especially older adults and/or individuals with disabilities). Volunteer participation may be affected by fluctuating costs for gas and repairs. Because a previous iteration of a driver reimbursement program stopped after running out of 5310 funding, a sustained and reliable funding source will be an important factor in restarting any future Ventura County

program. administrative processing and fraud protection. Furthermore, piloting free transit for a limited amount of time may deter ridership over the long run, leading to rider disappointment and mistrust. Therefore, it is important to secure a reliable and consistent source of funding to offset lost revenue.

#### **IMPLEMENTATION SUMMARY**

Goals Addressed	1 and 3
<b>Estimated Cost</b>	High
Ridership Potential	Low
Social Equity Potential	Medium
Level of Effort	Medium
Responsible Organizations	County transportation commission, consolidated transportation services agency, human service agencies, and public transit agencies

#### **Precedent**

TREP (Transportation Reimbursement Escort Program) is a self-directed, mileage reimbursement transportation service that complements public transportation in San Bernardino County. Volunteers such as friends and neighbors transport transitdependent older adults, people with disabilities, and others to access medical and other services where no transit service exists. Participants receive funds to reimburse the driver. If qualified, participants must identify someone who is willing to be their driver. Participants keep track of their trips and miles and report them at the end of the month. Participants can then relay the reimbursement to their

driver. Qualifying participants are unable to drive, unable to use other forms of transportations (such as buses), live in San Bernadino County's rural, mountain, or desert communities, and are not simultaneously using the complementary ADA paratransit service.

The Washington State Agency Council on Coordinated Transportation published the Volunteer Drivers Guide: A Guide to Best Practices (2013), which provides a framework for volunteer driver programs. MassMobility also compiles sample materials and practice briefs sharing lessons and best practices from volunteer driver programs in Massachusetts.

One-Seat (and/or On-Demand) Option for Cross-Jurisdictional Trips (Medium Priority Program and Service Strategy)

#### Overview

A byproduct of nine different bus systems across the county is that fixed-route and demand-response trips involving multiple agencies are too complicated. This important gap means that a hypothetical trip from Ojai to Thousand Oaks (which a stakeholder raised as a real possibility based on their personal experience) can take a significant amount of time. Intercity trips can also be expensive, especially when compared to trips involving fixed-route service—in some cases, passengers may pay up to \$6.00 a trip per provider (or \$12.00 one-way if using two providers) plus any additional fees incurred from transferring to LA ACCESS or other services. Additional desired transit connections have surfaced from parallel planning efforts. For example, the most frequent comment received during the public participation process of 2022-2023 Unmet Transit Needs Study highlighted the "repeat demand expressed for several years regarding connectivity between the cities of Fillmore and Moorpark." The suggestion of expanded on-demand cross-jurisdictional services addressing this gap was raised in multiple Coordinated Plan meetings, including those with CTAC/SSTAC and the caregivers affinity group.

Offering one-seat rides across service areas is the most important attribute of this strategy. A second but beneficial attribute to consider would be same-day (or ondemand) demand-response transit, which offers users of traditional paratransit and other services the opportunity to have trip and booking flexibility. Such a service can also help meet same-day travel needs as they arise, such as unexpectedly late or early work shifts, responding to family emergencies, and last-minute openings of appointments.

These trips are particularly important for people who do not have access to a personal vehicle. On-demand services offer a sense of autonomy and independence for customers but can also aid in lowering per/trip costs for the transit provider. Depending on how the program is defined, there is potential for this service to go to locations beyond minimum ADA paratransit service areas.

#### **Short-Term Implementation Steps**

- Consider engaging transportation network companies (TNCs) and local taxi companies to offer a pilot program, with the agency subsidizing trips for customers and/or serving as the centralized broker for such trips. In most cases, wheelchair accessible vehicles are not available through TNCs, and agencies have contracted with taxi companies to provide accessible service.
- An alternative option is to contract transit operators or a consolidated transportation services agency (CTSA) to provide the service. The administration and operation costs of such a service would have to be supported by additional funds, so an agency does not compromise any of their existing operations.

#### **Long-Term Implementation Steps**

 Continue to monitor operating costs per ride and other performance and usage metrics, especially when compared to the equivalent measurements for existing services like ADA paratransit.

#### **Potential Challenges**

Unless the one-seat option is implemented as an on-demand service, it will likely be operated initially by a public transit operator. Ongoing driver labor supply challenges may impact the feasibility of implementing this strategy. Additionally, the potential reduction in per-trip costs would need to be weighed against the increased costs of induced demand, especially for same-day service. Other

challenges include that, depending on the area (particularly in more rural areas), the availability of taxis and fully accessible vehicles (via taxi or TNC) may be more limited in general. Throughout the state, there has been a history of strained relationships between some transit agencies and third-party operators and/or brokerages. These tensions can result from reduced overall transit ridership or a lack of

regular communication, which can impact the efficacy and breadth of programs intended to serve an entire region. When implementing this strategy, agencies and partnering providers must also be mindful of service equivalencies for passengers with disabilities.

#### IMPLEMENTATION SUMMARY

Goals Addressed	1, 2, 3, and 4
<b>Estimated Cost</b>	High
Ridership Potential	Low
Social Equity Potential	High
Level of Effort	High
Responsible Organizations	County transportation commission, consolidated transportation services agency, public transit agencies, and human service agencies

#### **Precedent**

In San Diego County, a program for general purpose trips is managed by Facilitating Access to Coordinated Transportation (FACT), a nonprofit serving as the area's respective consolidated transportation services agency (CTSA). The program, RideFACT, serves people 60 years and older, as well as persons with disabilities throughout all 18 cities and many nonurban areas of San Diego County. When the program began in 2012, RideFACT helped establish FACT's countywide transportation brokerage. Brokerage members consist of private companies and nonprofits who offer transportation services. Members offer competitive rates as the brokerage operates on the lowest cost basis. Since then, FACT has expanded services to include a comprehensive referral database of transportation services operated by public transportation agencies, social service agencies, faithbased organizations, and specialized transportation services in San Diego County. Other services include special

event transportation and vehicle sharing programs (which are also handled through the brokerage).

Connexion Plus, the complementary paratransit system provided by the Jacksonville Transit Authority (JTA), was established to offer premium paratransit services for JTA's current Connexion customers. Connexion Plus allows customers to reserve and experience private, same-day, door-to-door paratransit services in Duval County, Florida. JTA partnered with UZURV to offer the Connexion Plus services. UZURV is an adaptive transportation network company that offers on-demand paratransit services and assisted mobility. Customers can call JTA customer service to request a ride a minimum of 2 hours in advance of the requested pick-up time. Fares are collected by credit card only, and the service costs \$6.00 for the primary passenger within a 15-mile range, with \$2.00 for additional 15 miles. Friends and family may ride with the passenger for a \$4.00 fare; with free fares for Personal Care Attendants (PCAs).

**Feeder Services to Existing Regional and Inter-County Transit Hubs** (Medium Priority Program and Service Strategy)

#### Overview

For some people who live or work in Ventura County, there is interest accessing longerdistance or commuter transit (such as Metrolink or VCTC Intercity services), but gaps remain between the locations where such services stop and the final origin/ destination points for many potential riders. Additionally, with projected population growth in Fillmore and Santa Paula, which are not well served by rail, and Moorpark expected to outpace central cities like Ventura, there will be a growing need to alleviate pressures on the countywide transportation system through a comprehensive multimodal approach. By connecting outlying areas to the highfrequency/high-capacity trunk routes of the core transit network, a feeder service carries the potential for additional people to ride without depending on a personal vehicle or an expensive taxi/TNC trip to access the transit network. Feeder services can be demand-response or fixed-route, but their intent is to help improve the coverage of the overall network.

This strategy may help overcome barriers related to cross-county and inter-county trips, which was identified as a key Coordinated Plan need. It was also suggested in meetings with representatives of the Naval Base and educational institutions (CSU-Channel Islands and Ventura Adult and Continuing Education).

After local transit service is restored by agencies to pre-pandemic levels, agencies may consider connections between outlying locations (e.g., Port Hueneme, Point Mugu,

and CSU-Channel Islands) and transit centers providing connecting services to Los Angeles and Santa Barbara Counties.
Although many cross-county and intercountry transit rides may be a relatively small portion of current trips from the perspective of local transit agencies, there is potential for adding new riders through feeder services and the strategy overlaps with the VCTC mission to improve countywide connectivity.

#### **Short-Term Implementation Steps**

- Stakeholders who voiced concerns in the Coordinated Plan providers and stakeholders survey that "information on local transit services is not always available or easy to understand" should be consulted for suggestions on where service needs to go.
- As an alternative to an entirely new service, it may be worth exploring more transfer opportunities akin to the transfer between local fixed-routes, ADA paratransit/Dial-a-Ride (DAR) services, express bus routes, and commuter rail at Camarillo. At that location, there are also opportunities for transferring between regional DAR service (CONNECT) and local DAR transit in Camarillo, Regardless of mode, coordinated transfers at transit centers — achieved through adjustments in scheduling and fare cross-honoring are worth exploring for the purpose of reducing barriers to inter-county and cross-county transit travel.
- Identify potential funding sources, particularly from significant employers and developments.

#### **Long-Term Implementation Steps**

 A specialized pilot for ADA eligible patrons to take a specific number of round trips per month could be incorporated into a feeder service to transfer points.  Trip pairs and corridors which continue to remain unserved may be proposed as part of a package of future multimodal transportation projects that would originate through an expansion of funding.

#### **Potential Challenges**

This strategy may be affected by ongoing driver labor supply challenges. In addition, transferring between transit routes may be a challenging experience for older adults with limited stamina, even at a staffed station with restrooms.

Some transit routes connecting outlying locations, such as VCTC Intercity routes 97 and 99, are partially funded by serviced employers like CSUCI. These funding entities, already dependent on parking

revenues and other streams which were unexpectedly limited during the pandemic, may be strained or hesitant to program any additional routes.

Past pilot connections, such as Metrolink to Thousand Oaks, have also been introduced with limited success. Deliberate involvement from current transit riders — paired with marketing to potential riders — are important for keeping such a service sustainable into the future.

Additional effort must also be made to interline services. The feeder route and driver shift schedules may need to revolve around arrival and departure times of the main connecting service. Otherwise, the amount of time riders spend waiting for a transfer may be unacceptably long.

#### **IMPLEMENTATION SUMMARY**

Goals Addressed	1, 2, and 3
Estimated Cost	High
Ridership Potential	High
Social Equity Potential	Medium
Level of Effort	High
Responsible Organizations	County transportation commission, consolidated transportation services agency, and public transit agencies

#### **Precedent**

The Central Transportation Planning Staff (CTPS) for the Boston region has a guidebook on best practices for the operations of a successful community shuttle program. Beyond examples of shuttle programming through Transportation Management Associations (TMAs), the guidebook also features critical questions to ask and stakeholders to involve throughout the entire process.



# Conclusion

The Coordinated Plan is a reference for public, private, and non-profit transportation and human service organizations seeking an understanding of the transportation options for people with special needs throughout Ventura County. It also serves as a guide for government decision-makers and community leaders to enact strategic policies, programs, and infrastructure improvements that help meet the mobility needs of older adults, people with disabilities, people with low incomes, veterans, and youth. It is now the responsibility of the State, Ventura County, local communities, and other partners to implement the strategies set by this plan.

#### **NEXT STEPS**

In the past few years, Ventura County has experienced many of the same difficulties also facing the United States, including increased cost of living 31 and risks associated with climate change. Along with the impacts of the COVID-19 pandemic that are still felt today, these challenges call greater attention to the longstanding disparities in access to affordable healthcare, economic and educational opportunities, and social services. The key population groups that are the focus of this Coordinated Plan may continue to be at risk of isolation. poverty, and other obstacles to living a long and dignified life.

Ventura County Transportation
Commission can rise to the challenge of
addressing these disparities by
implementing the Coordinated Plan
strategies. Additional steps can be taken
in the near term by VCTC and its
implementation partners to ensure
implemented policies, programs and
services, and infrastructure
improvements directly respond to
community-identified needs and gaps.

#### **EXPAND COMMUNITY INVOLVEMENT**


The ongoing risk of contracting COVID-19 limited the availability for in-person engagement and the key populations that are the focus of the Coordinated Plan (particularly people with disabilities and people with low incomes) may not have had access to online resources. Between the adoption of this Coordinated Plan and its subsequent update, VCTC and its implementation partners should continue outreach and engagement efforts to communities that were isolated during the pandemic as well as communities that are historically excluded from the planning process, such as individuals who are unsheltered or are primarily Spanish-speaking. This may involve deepening existing or establishing new relationships with community-based organizations, such as the Westminster Free Clinic, and community leaders who are seen as trusted partners of the community to build inroads within hard-to-reach communities. This may also involve formalizing requirements to provide

translated materials and interpretation services for all public outreach and engagement efforts so that non-English speaking households can participate in local and regional decision-making processes.

#### **COORDINATE WITH TIES**

In addition to the Coordinated Plan Update, VCTC has been leading an exploratory effort to identify potential efficiencies in the delivery of local and regional bus transit throughout Ventura County. The Transit Integration and Efficiency Study (TIES) will include specific recommendations that may impact the implementation of priorities in the near-term. With the TIES planning process still underway, VCTC should ensure the high priority strategies of this Coordinated Plan align with recommendations in the TIES.





# **Directory of Transportation Providers**

							Popul	ation Served													. Oi	ther Transportati	ion Progran	ns	
						People in	People										Transportation	Transportation	Provide		Broker	Broker			
Organization	Contact Info	General public	People with physical disabilities	People with development or cognitive disabilities	Seniors (65 or older)	recovery from	chronic	Low-income people	Youth (17 or younger)	Veterans	Unhoused / unsheltered		Tribal nations	Other (please specify)	Area(s) Served	Organization Type	Services Directly Provided	Services Coordinated / Contracted	transit tickets / passes to clientele	Provide Taxi vouchers to clientele	transportation	transportation services by professional drivers	Provide Lyft or Uber credits	Provide trip travel planning assistance guidance	Other (please specify)
Gold Coast Veterans Foundation	4001 Mission Oaks Blvd, Ste. D. Camarillo, CA 93012		Х	х	Х	х	х	х		Х	х	Х			* Entire county * In some cases, other counties served as well.	* Nonprofit transportation provider	* Demand-response service * Program transportation								* Free door to door transportation for unhoused veterans.
	805-482-6550														serveu as well.		* Non-emergency medical transportation	1							
City of Fillmore	250 Central Ave Fillmore, CA 93015	Х	Х	х	х	Х	х	х	Х	Х	Х	х			* Fillmore	* City Government/Loc al Government		VCTC - Public Transportation Services	Х						
Interface Children & Family Services	805-616-2912 805-524-1500 4001 Mission Oaks Blvd,	х	X	X	Х	X	x	х	х	Х	х	Х	Х		* Entire county	* Nonprofit		Lyft - Schedule					Х	X	
·	Ste. I Camarillo, CA 93012 805-485-6114														·	human services agency		and fund Lyft rides in specific circumstances							
City of Moorpark	799 Moorpark Ave	Х	х	х	Х			Х	Х	Х					* Moorpark	* Local	* Fixed-route service	City of Thousand	Х						* Public transit
	Moorpark, CA 93021 805-517-6200															Government Agency providing public transit	* Demand-response service	Oaks - Contract with Thousand Oaks for public transit services							service
Ojai Trolley Service	408 S. Signal St Ojai, CA 93023 805-646-8851	Х	Х	х	Х	Х		Х	Х	х	Х	Х			* Unincorporated Ventura County urban areas * Ojai	* Public transit agency * Nonprofit transportation	* Fixed-route service		Х						
	803-040-8831														* Meiners Oaks * Mira Monte	provider									
Jewish Family Service	740 E Main St	Х		Х	Х	Х		Х	X	Х		Х			* Ojai	* Nonprofit									
	Ventura, CA 93001 805-641-6565														* Oxnard * Santa Paula * Ventura	human services agency * Healthcare									
Food Share of Ventura County	4156 Southbank Rd	Х	Х		Х	X		Х	Х	Х	Х	Х	Х		* Entire county	* Nonprofit									
	Oxnard, CA 93036 805-983-7100															human services agency									
CSU Channel Islands	One University Dr Camarillo, CA 93012	Х	Х	х	Х	Х		Х	Х	Х	Х	х	Х		* Camarillo	* Education		VCTC, Vista - Transportation	Х					х	
Ventura Regional Fire Safe Council	805-415-0020 3451 Foothill Rd, Ste. 207 Ventura, CA 93003	Х	X	х	Х			Х	Х	Х	Х	Х	Х		* Entire county	* Fire Safe Council									
City of Ventura	805-746-7365 501 Poli St Ventura, CA 93001	Х	Х	х	Х	Х	х	Х	Х	Х	Х	X	Х		* Ventura	* City * Nonprofit human services			Х	Х	х	х	Х	х х	* Provide resource references (when needed)
	550 N Ventura Ave Ventura, CA 93001															agency * Local Government -									needed)
	805-654-7740 805-648-3035 805-658-4726															Municipality									
City of Oxnard	305 W Third St Oxnard, CA 93030	Х	Х	х	Х	Х	х	Х	Х	Х	Х	Х	Х		* Oxnard	* City government		Gold Coast Transit District - Local transit							
Ventura County Pregnancy Center	805-200-5283 1732 Palma Dr #103 Ventura, CA 93003							Х	Х			X		* Pregnant women * Parents	* Entire county	* Nonprofit human services agency		service							
	805-644-3307													with toddlers		* Faith-based organization									
Ventura County Probation Agency	800 South Victoria Ave Ventura, CA 93009													* Clients under probation		* Ventura County Probation			Х						
	805-204-5901													supervisio n		Agency									
Caregivers, Volunteers Assisting the Elder	r 1765 Goodyear Ave, Ste. 205 Ventura, CA 93003		х	Х	Х		х	Х		Х	Х	Х			* Entire county	* Nonprofit human services					х				* Provide paratransit resource information
	805-658-8530															agency	* Non-emergency medical transportation	1							

# **Directory of Transportation Providers**

							Popul	ation Served													0	ther Transportat	ion Prograr	ns		
Organization	Contact Info	General public	People with physical disabilities	People with developmen or cognitive disabilities	t (65 or	People in recovery from substance abuse	People chronic medical meeds (e.g., kidney dialysis)	Low-income people	Youth (17 or younger)	Veterans	Unhoused / unsheltered		y Tribal nations	Other (please specify)	Area(s) Served	Organization Type	Transportation Services Directly Provided	Transportation Services Coordinated / Contracted	Provide transit tickets / passes to clientele	Provide Taxi vouchers to clientele	Broker transportation services by volunteer drivers	Broker transportation services by professional drivers	Provide Lyft or Uber credits	Provide trip planning assistance	Provide travel training guidance	Other (please specify)
Ventura County Area Agency on Aging	Ste. 100 Ventura, CA 93003		х	х	х		х	х		х	х	х		* Seniors (6	* Entire county	* Public human services agency * Advocacy organization		AtoB Transportation - Door through door non-	х			х	х			
	805-477-7300																	emergency medical transport								
No Company	3000 Shirley Dr 805-322-3305	х													* Entire county * Santa Barbara county * Los Angeles	* Transit agency contractor		RATP Dev - Dial-A	х							
ILRC, Inc	702 County Sq Dr, Ste. 105 Ventura, CA 93003		х	Х	х		Х								county * Entire county	* Advocacy organization										
OASIS (Older Adult Services and Intervention Systems)	805-962-0595 25 N Las Posas Rd Camarillo, CA 93010 805-987-2083				х			Х		х		х			* Camarillo * Fillmore * Moorpark * Oxnard * Port Hueneme * Santa Paula	* Volunteer driver program * Advocacy organization	* Non-emergency medical transportation	1							r	Volunteers provide des to doctor ppointments
City of Simi Valley	490 W. Los Angeles Ave Simi Valley, CA 93065	х	х	Х	х										* Ventura * Simi Valley	* Public transit agency	* Fixed-route service * Demand-response service	Thousand Oaks - E	х						х	
Conejo Unified School District	805-583-6482 750 Mitchell Rd Newbury Park, CA 91320 805-498-4557								x						* Thousand Oaks	* Youth transportation provider (e.g. school		American Transportation - Home to school bus service								Home to school buservices
Boys & Girls Club of Camarillo	1500 Temple Ave														* Camarillo	transportation, Head Start, before/after- school childcare) * Nonprofit									*	Afterschool
·	Camarillo, CA 93010 805-482-8113							х	х			х				human services agency									1	ransportation
Community Action of Ventura County	621 Richmond Ave Oxnard, CA 93030 805-436-4025														* Entire county * Unincorporated Ventura County urban areas * Camarillo * Fillmore	* Nonprofit human services agency										
		х	х	х	x	х	Х	х		х	Х	Х			* Moorpark * Ojai * Oxnard * Port Hueneme * Santa Paula * Simi Valley * Thousand Oaks * Ventura				х							
James Storehouse, Inc.	3543 Old Conejo Rd #105 Newbury Park, CA 91320 805-499-7161				х	х		х	х		х	х		* Foster and trafficked youth and their caregiving families	* Entire county	agency * Advocacy organization	* Program transportation * Social workers also provide transportation for their clients to our programs						х			
Ventura County Continuum of Care	800 S Victoria Ave, L#1940 Ventura, CA 93009 805-654-3838										x				* Entire county	* Public human services agency									p p	Funding rganization with artner agencies that rovide
The Arc of Ventura County	3340 E Los Angeles Ave Simi Valley, CA 93065 805-527-1358			x											* Ventura	* Nonprofit human services agency			х							ransportation ssistance
	401 Hodencamp Rd Thousand Oaks, CA 91360- 5467		x	x	X										* Moorpark * Simi Valley * Thousand Oaks	* Nonprofit human services agency									f	Broker Dial-a-Ride or Adult Day Prograi articpants
Senior Concerns	805-497-0189																									

# **Directory of Transportation Providers**

							Popu	lation Served												0	ther Transportat	ion Progra	ms		
Organization	Contact Info	General public	People with physical disabilities	People with development or cognitive disabilities	nt (65 or	People in recovery from substance abuse	People chronic medical meeds (e.g., kidney dialysis)	Low-income people	Youth (17 o	Veterans	Unhoused / unsheltered	y Tribal nations	Other (please specify)	Area(s) Served	Organization Type	Transportation Services Directly Provided	Transportation Services Coordinated / Contracted	Provide transit tickets / passes to clientele	Provide Taxi vouchers to clientele	Broker transportation services by volunteer drivers	Broker transportation services by professional drivers	Provide Lyft or Uber credits	Provide trip planning assistance	Provide travel training guidance	Other (please specify)
Area Housing Authority of the County Ventura	of 1400 W Hillcrest Dr Newbury Park, CA 91320 805-480-9991							x						* Unincorporated Ventura County urban areas * Camarillo * Fillmore * Moorpark * Ojai * Simi Valley	* Housing Authority										
Channel Islands Social Services	4000 Calle Tecate Rd, Ste. 200 Camarillo, CA 93012 805-384-0983			x											operated business providing respite care and	service * Program								i	Life skills; ndependent living skills
Mobility Management Partners	330 Wood Rd, Ste. A Camarillo, CA 93010 888-667-7003	х	х	х	Х			х	х	х				* Entire county	* Nonprofit human services agency										ADA Eligibility Certification Services
CONNECT InterCity Regional ADA/Dial- Ride Service			х	x	х									service to  * Moorpark  * Thousand Oaks  * Simi Valley  * Somis  * Camarillo	provided through an agreement between the cities of Thousand Oaks, Simi Valley, Moorpark, and Ventura County as members of the East County	* Demand-response s	ervice								

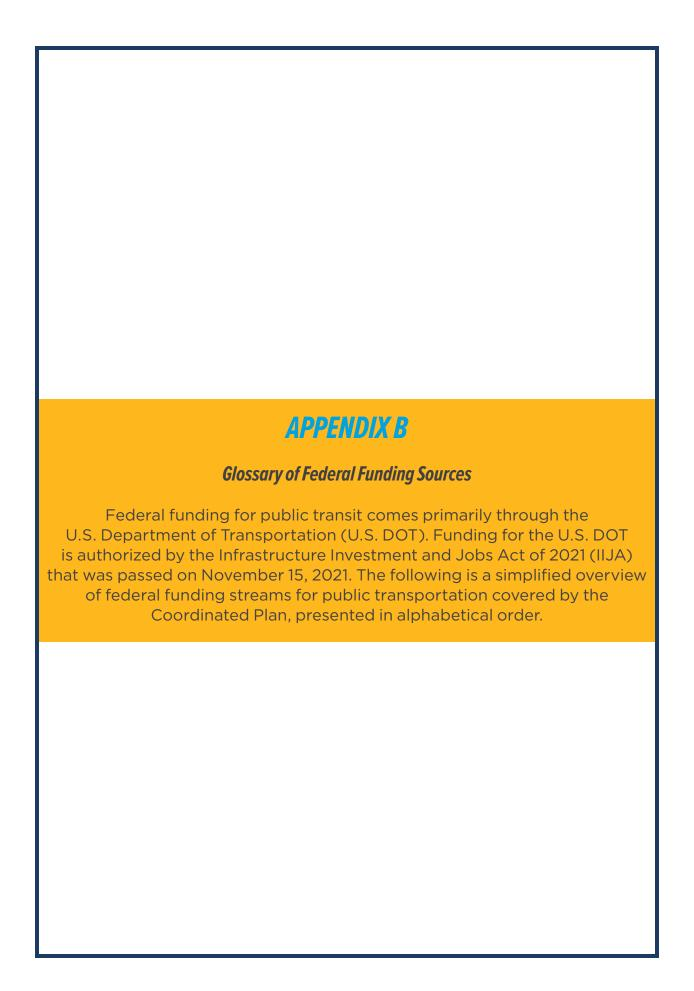
## FIGURE 1 FIXED-ROUTE BUS FARES ACROSS TRANSIT PROVIDERS IN VENTURA COUNTY

Fare Type	VCTC Ventura County Intercity	GCTD Gold Coast Transit District	TOT Thousand Oaks Transit	SVT Simi Valley Transit	MCT Moorpark City Transit	CAT Camarillo Area Transit	Ojai Trolley Ojai Trolleys	Valley Express Santa Paula, Fillmore, Piru
Students	\$1.75 (Ventura County, Zone 1)  \$4 (Out of Ventura County, Zone 2)  College students ride free with valid school ID (from CLU, CSU-Channel Islands, Moorpark College, Oxnard College or Ventura College) - pilot program will continue through 2022-23 academic year	\$1.50  College students ride free with valid school ID (from CLU, CSU-Channel Islands, Moorpark College, Oxnard College or Ventura College) - pilot program will continue through 2022-23 academic year	\$2.00  College students ride free with valid school ID (from CLU, CSU-Channel Islands, Moorpark College, Oxnard College or Ventura College) - pilot program will continue through 2022-23 academic year  Students (1st through 12th grade) can also purchase a 31 day bus pass for \$28.00	\$1.50  College students ride free with valid school ID (from CLU, CSU-Channel Islands, Moorpark College, Oxnard College or Ventura College) - pilot program will continue through 2022-23 academic year	\$1.00  College students ride free with valid school ID (from CLU, CSU-Channel Islands, Moorpark College, Oxnard College or Ventura College) - pilot program will continue through 2022-23 academic year  Discount ticket books for adults and students are \$10 for a pack of eleven tickets	\$1.00  College students ride free with valid school ID (from CLU, CSU-Channel Islands, Moorpark College, Oxnard College or Ventura College) - pilot program will continue through 2022-23 academic year	\$1.50  College students ride free with valid school ID (from CLU, CSU-Channel Islands, Moorpark College, Oxnard College or Ventura College) - pilot program will continue through 2022-23 academic year	\$0.60 for Youth  College students ride free with valid school ID (from CLU, CSU-Channel Islands, Moorpark College, Oxnard College or Ventura College) - pilot program will continue through 2022-23 academic year
Seniors	\$0.80 (Zone 1) \$2.00 (Zone 2) (seniors aged 65 and older)	\$0.75 (ages 65 to 74) Free for seniors age 75+	\$0.50 (seniors age 65+)	\$0.75 (seniors age 65+)	Free (seniors age 65+/ Medicare card)	\$0.50 (seniors age 65+) Free for Leisure Village Residents	\$0.75 (Seniors 65 to 74) Free for seniors age 75+	\$0.60
Disabled / Medicare	\$0.80 (Zone 1) '\$2.00 (Zone 2) (Medicare)	\$0.75 (for veterans, those with Medicare Card or with a GCTD Reduced Fare ID Card -which is issued to veterans, seniors age 65+, people with Medicare card or ADA ID, and disabled individuals)	\$0.50 (Disabled/ Medicare/ Medi-Cal)	\$0.75 (ADA-certified / Medicare card holders)	Free (ADA I.D. card or Medicare card)	\$0.50 (Proof of disability / Medicare card)	\$0.75 (Medicare recipients/ADA/ persons with disabilities)	\$0.60 (Medicare)
Children	Free (ages under 5, with a paying customer)	Free (height below 45" accompanied by a paid fare)	Free (5 and below, with a paying customer)		Free (5 and under with a parent, guardian, or responsible person 16+)	Free (ages under 6)	Free (height below 45")	Free (ages under 5 with a paying adult rider)

Fare Type	VCTC Ventura County Intercity	GCTD Gold Coast Transit District	TOT Thousand Oaks Transit	SVT Simi Valley Transit	MCT Moorpark City Transit	CAT Camarillo Area Transit	Ojai Trolley Ojai Trolleys	Valley Express Santa Paula, Fillmore, Piru
ADA and DAR card- holders	\$0.80 (Zone 1) \$2.00 (Zone 2) (ADA Cardholder)	\$0.75 (ADA ID or with a GCTD Reduced Fare ID Card)	\$0.50 (Disabled/ Medicare/ Medi-Cal)	\$0.75 (ADA-certified / Medicare card holders)	Free (ADA I.D. card or Medicare card)	\$0.50 (Proof of disability / Medicare card)	\$0.75 (Medicare recipients/ADA/ persons with disabilities: Medicare card, Gold Coast Transit Reduced Fare ID Card or ADA ID)	\$0.60 (ADA)
Transfers Between Agencies	Free transfers to GCTD (fixed-route only), Moorpark City Transit, Ojai Trolley, Thousand Oaks Transit, Simi Valley Transit, VCTC Intercity (\$1.50 upcharge for Coastal Express), Valley Express Fixed-Route (\$0.25 upcharge for DAR), SBMTD (\$1.00 upcharge). If you have a Metrolink or Amtrack ticket, you can ride the bus.	Free for VCTC Local Zone 1 (upcharge for Zone 2) when purchasing the 15 Ride GCTD or when buying 1 individual ride (asking for a transfer in both situations), max 2 hours allowed for each transfer.  Free transfer from Route 16 to the Ojai Trolley (within two hours).  If you have a Metrolink or Amtrack ticket, you can ride the bus for free (only one bus).	Free transfer between TOT and VCTC routes	Transfers for connections to VCTC InterCity Bus available upon request (no cost information)	Free transfers between VCTC Intercity and MCT	Free Go Access	Free Transfers from Gold Coast Transit	Free transfers to Valley Express and VCTC Hwy 126.  DAR transfer is \$0.50

## FIGURE 1 FIXED-ROUTE BUS FARES ACROSS TRANSIT PROVIDERS IN VENTURA COUNTY

Fare Type	VCTC Ventura County Intercity	GCTD Gold Coast Transit District	TOT Thousand Oaks Transit	SVT Simi Valley Transit	MCT Moorpark City Transit	CAT Camarillo Area Transit	Ojai Trolley Ojai Trolleys	Valley Express Santa Paula, Fillmore, Piru
Day pass / more-rides pass (Adult / discount categories)	N/A	Day Pass \$4.00/ \$2.00 for Seniors 65+, veterans, those with Medicare Card, ADA ID or GCTD Reduced Fare ID Card (children under 45' and seniors age 75+ and College Students ride free)  15-Ride Pass: \$20.00/\$15 for Children and Youth 0-18 (including students in Elementary, Middle, and High School) /\$10 for seniors age 65+, veterans, those with Medicare Card, ADA ID or GCTD Reduced Fare ID Card  Children under 45', seniors age 75+ and College Students ride free	10-rides: \$16 regular/\$4 (Seniors 65+/ Disabled/ Medicare/ Medi-Cal) 7-day pass: \$16 regular / \$4 (Seniors 65+/ Disabled/ Medicare/ Medi-Cal)	\$5.00/\$2.50 reduced fare	Discount ticket books for adults and students are \$10 for a pack of eleven tickets	10 ride tickets available  Fixed-Route: \$10.00 general purpose / \$5.00 ADA and 65+  Local DAR: \$30.00 general purpose / \$20.00 ADA and 65+  Regional DAR: \$60.00 direct service for seniors age 65+ and ADA / \$30.00 transfer service for seniors age 65+ and AD	\$4.00 / \$2.00 reduced fare \$30 for pack of 25 Tokens.	N/A
31-day pass / months (Adult / discount categories)	\$50.00 (Zone 1) / \$25.00 for discount categories  \$130.00 (Zone 2) / \$65.00 for discount categories  UMO / VCbuspass are additional ways to purchase tickets, but they have the same cost per ticket or for 31-day passes	Adult: \$50.00  Children and Youth 0-18 (including students in Elementary, Middle, and High School): \$40.00  Seniors age 65+, veterans, those with Medicare Card, ADA ID or GCTD Reduced Fare ID Card: \$25.00  Children under 45', seniors age 75+ and College Students ride free	31-Day Bus Pass Available: \$50.00 regular/ \$14.00 (Seniors 65+/Disabled/ Medicare/ Medi-Cal) Students (1st through 12th grade) \$28.00	\$50.00 / \$25.00 reduced fare	N/A	Valid for calendar month \$120.00 for general purpose /\$80.00 for ADA and seniors age 65+	N/A	31-Day fixed-route pass: \$20.00 31-Day fixed-route pass (reduced): \$10.00 31-Day Super Pass (DAR + Fixed): \$30.00 / \$25.00 reduced



#### Federal Program **Eligibility Application** Accelerating Innovative Mobility (AIM) Eligible activities include all activities leading Application opportunities are posted in the to the development and testing of innovative form of a Notice of Funding Opportunity mobility, such as: (NOFO). Program Goals Identify, test, and prove out new approaches, Planning and developing business technologies, and service models models In 2020, 25 public transit projects were Promote the promising mobility innovations Obtaining equipment and service selected across 24 states and 1 territory to that can be implemented more broadly Acquiring or developing software and receive \$14 million in funding. Funding through FTA's capital improvements hardware interfaces to implement the amounts ranged from \$40,000 to \$2.3 Establish a nation network of transit million. stakeholders that are incorporating Operating or implementing the new innovative approaches and business models service model to improve mobility Evaluating project results The federal share of project costs under this program is limited to 80 percent. Proposers may seek a lower federal contribution. The applicant must provide the local share of the net project cost in cash, or in-kind, and must document in its application the source of the local match. 2 American Rescue Plan Act of 2021 Appropriations include: Applications are competitive and submitted \$26.6 billion allocated by statutory online. Includes \$30.5 billion in supplemental formulas to urbanized and rural areas appropriations allocated to support the transit and tribal governments. Eligible FTA will send notification when funding is industry during the COVID-19 public health activities for urbanized areas include available for obligation through the Transit Award Management System (TrAMS). emergency. Planning, engineering, design and evaluation of transit projects and other technical transportation-related studies FTA most recently announced Notice of Capital investments in bus and Funding Opportunity September 7, 2021. bus-related activities such as replacement, overhaul and rebuilding of buses, crime prevention and security equipment and construction of maintenance of passenger facilities Capital investments in new and existing fixed quideway systems including rolling stock, overhaul and rebuilding of vehicles, track signals, communications, and computer hardware and software. Associated transit improvements and certain expenses associated with mobility management programs Preventative maintenance and some Americans with Disabilities Act complementary paratransit service \$2.2 billion to FTA grant recipients in communities that demonstrate additional pandemic-associated needs.

	Federal Program	Eligibility	Application
3	Rebuilding American Infrastructure with Sustainability and Equity (RAISE) (formerly TIGER and BUILD) Funds investment in transportation infrastructure, including transit. Overall, USDOT has awarded \$9.9 billion to more than 700 projects.	RAISE projects are rigorously reviewed and selected on merit based on statutory criteria of:  Safety Environmental sustainability Quality of life Economic competitiveness and opportunity State of good repair Partnership and innovation	Current Notice of Funding Opportunity for \$1.5 billion in total funding, representing a 50% increase in available funds compared to last year, when applicants requested \$10 in funding for every \$1 available.  In 2021, 63 funded projects received funding amounts ranging between \$2 million and \$25 million.
4	Capital Investment Grants (CIG) – 5309  Discretionary grant program funds transit capital investments, including heavy rail, commuter rail, light rail, streetcars, and bus rapid transit.  Fiscal Years 2022-26 each have \$3 billion in authorized funding subject to appropriation, with additional \$1.6 billion per year in advanced appropriations.	The Fixing America's Surface Transportation Act (FAST) requires projects fall under 1 of 3 categories (detail quidance link): New Starts  • Under IIJA, total project cost is equal to or greater than \$400 million or total New Starts funding sought under CIG is less than \$150 million (link)  • New fixed guideway system (light rail, commuter rail, etc.) • Extension to existing system  • Fixed guideway BRT system  Small Starts  • Under IIJA total project cost is less than \$400 million and total Small Starts funding sought those seeking funding through the Expedited Pilot Program (EPPD) or CIG is less than \$150 million (link)  • New fixed guideway systems (light rail, commuter rail, etc.) • Extension to existing system • Fixed guideway BRT system  Core Capacity projects are substantial corridor-based BRT system  Core Capacity projects are substantial corridor-based investment in existing fixed-guideway system, which must: • Be located in a corridor that is at or over capacity or will be in five years • Increase capacity by 10% • "not include project elements designated to maintain a state of good repair"	Federal transit law requires transit agencies seeking CIG funding to complete a series of steps over several years.  New Starts and Core Capacity projects require completion of two phases in advance of receipt of a construction grant agreement—Project Development and Engineering.  Small Starts projects require completion of one phase in advance of receipt of a construction grant agreement — Project Development.  Projects must also be rated by FTA at various points in the process according to statutory criteria evaluating project justification and local financial commitment.

#### Federal Program **Eligibility Application Enhances Mobility of Seniors and Individuals** Eligible project examples include: The \$1.9 billion in available Section 5310 with Disabilities - Section 5310 (link) funds in the IIJA are apportioned among the Buses and vans Wheelchair lifts, ramps, and securement states by a formula which is based on the Section 5310 provides formula funding to states devices number of seniors and people with for the purpose of meeting the transportation with Transit-related information technology disabilities in each state according to the disabilities when the transportation service systems latest available U.S. Census data. provided is unavailable, insufficient, or Mobility management programs inappropriate to meeting these needs. Acquisition of transportation services under a contract lease, or other arrangement Travel training Volunteer driver programs Building an accessible path to a bus Improving signage, or wayfinding technology Incremental cost of providing same day service or door-to-door service Purchasing vehicles to support new accessible taxi, ridesharing and/or vanpooling programs Mobility management programs Enhancing Mobility Innovation (link) Eligible projects fit under one of two topical On November 12, 2021, FTA released a Notice of Funding Opportunity (NOFO) to areas: solicit project proposals for the Enhancing Promotes technology projects that center the passenger experience and encourage people to 1. Develop novel operational concepts and/or Mobility Innovation Competitive Funding get on board, such as integrated fare payment demonstrate innovations that improve Opportunity. The NOFO made available \$2 system sand user-friendly software for mobility and enhance the rider experience, million in Fiscal Year 2021 funds. demand-response public transportation. focused on innovative service delivery models, creative financing, novel The federal share of projects cost under this partnerships, and integrated payment program is limited to 80%. solutions, or other innovative solutions. This includes all activities leading to uncovering the next iteration of promising technologies, practices and strategies that accelerate innovations in mobility for transit, including, but not limited to, technology scanning and feasibility analysis, stakeholder engagement and outreach, planning, acquiring essential equipment or services, project implementation, modeling forecasts of climate and equity impacts of proposed novel concepts and evaluating project results. 2. Develops software to facilitate demand-response public transportation that dispatches transit vehicles through riders' mobile devices or other means. Eligible activities may include establishing user needs; defining system requirements; development, validation, and verification of the software; modeling and simulation; and/or pilot implementation, with a software solution.

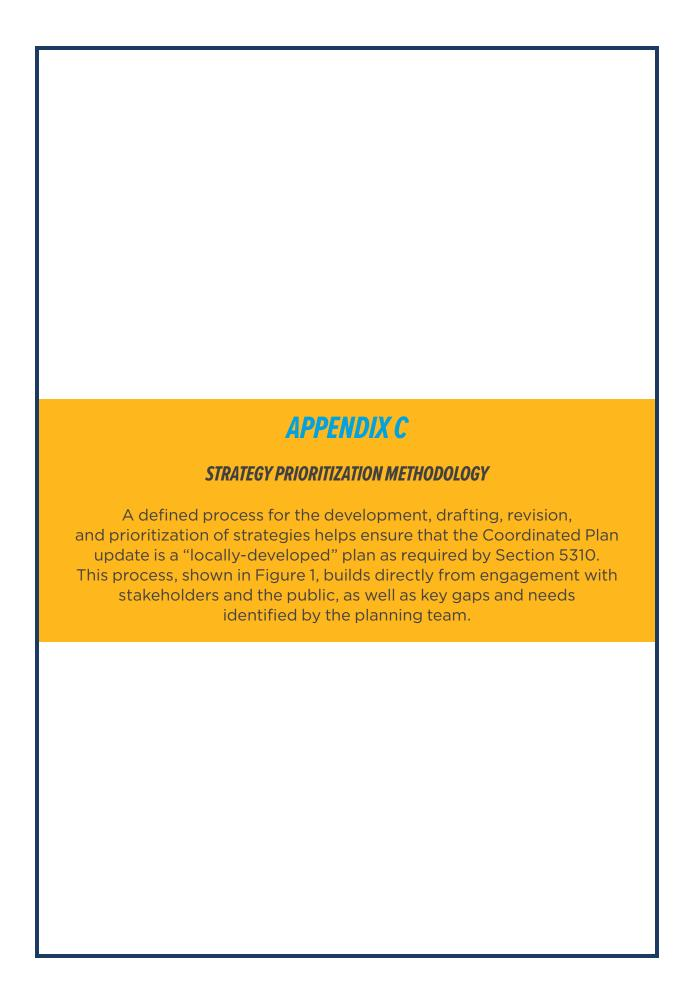
#### **Eligibility** Federal Program **Application** Expedited Project Delivery (EPD) Pilot Program Eligible projects are new fixed guideway Applications will be accepted on a rolling Section 3005(b) (link) capital projects. Small Starts projects, or Core basis until up to eight grants are awarded, Capacity improvements that have not subject to funding availability. FTA will notify Aimed at expediting delivery of new fixed entered into a full funding grant agreement applicants in writing within 120 days after the guideway capital projects, small starts projects, or with TA. The law defines these types of receipt of complete application whether the core capacity improvement projects. eligible projects for the EPD Pilot Program in application has been approved. a manner similar to, but not entirely the same These projects must: as FTA's Capital Improvement Grants (CIG) FTA last announced a Notice of Funding Utilize public-private partnerships Opportunity on July 28, 2020 (link). program. Be operated and maintained by employees of an existing public transportation provider Have a federal share not exceeding 25% of project cost Formula Grants for Rural Areas - Section 5311 8 Eligible activities include capital, operating, The IIJA allocates over \$4.6 billion in total (link) and administrative assistance to state funding from FY 2022 through FY 2026. agencies, local public bodies, nonprofit Formula funding to states for the purpose of organizations, and operators of public transit For the RTAP program. FTA allocates supporting public transit in rural areas with a \$65,000 to each state and then allocates the service. population of less than 50,000, where many balance of funds to each state based on an residents often rely on public transit to reach their FTA bases 80% of the statutory formula on administrative formula using the destinations. The program also provides funding the rural population of the states and 20% non-urbanized population according to the for states and national training and technical percent of the formula on land area. No state most recent decennial census. assistance through the Rural Transit Assistance may receive more than 5% of the amount Program (RTAP) also known as the Section 5311(b) apportioned for land area. In addition, FTA (3) program (link). adds amounts apportioned according to the Growing States formula factors to rural areas. Each state prepares for an annual program of projects, which must provide for fair and equitable distribution of funds within the state and must provide for maximum feasible coordination and transportation services assisted by other federal sources. FTA must make 15% of the Section 5311 funds available in each state for improvement of intercity bus services, also known as the Section 5311(f) program. The funds are to be used for planning, infrastructure, and operating needs related to the linkage of cities through intercity bus carriers, unless the chief executive officer of the state certifies that the intercity bus service needs of the state are begin met adequately. If all funds are not obligated to intercity bus improvements, the funds may revert to the general Section 5311 program for public transit in rural areas.

	Federal Program	Eligibility	Application
9	Grants for Buses and Bus Facilities Program  To assist in the financing of buses and bus facilities capital projects, including replacing, rehabilitating, purchasing, or leasing buses or related equipment, and rehabilitating, purchasing, constructing, or leasing bus-related facilities.	<ul> <li>Eligible Activities</li> <li>Capital projects to replace, rehabilitate, and purchase buses, vans, and related equipment,</li> <li>Capital projects to construct bus-related facilities, including technological changes or innovations to modify low or no emissions vehicles or facilities</li> </ul>	Competitive allocation provides funding for major improvements to bus transit systems that would not be available through formula allocations.  FTA last announced a Notice of Funding Opportunity due May 2022 (link).
10	Helping Obtain Prosperity for Everyone (HOPE) Program (link)  Supporting projects to improve transit services or facilities within areas of persistent poverty.  Benefits would include reductions in fatalities on rural transportation infrastructure and increased jobs and healthcare access through improved services and facilities.	Eligible projects include planning, engineering, technical studies, or financing plans in locations where poverty is persistent. An "area of persistent poverty" is defined as a county in which at least 20% of the population has been living in poverty for at least the past 20 years.  Grants are intended for eligible recipients or subrecipients for Sections 5307, 5310, or 5311.	On October 7, 2020, \$8.5 million in funds were granted to 25 projects in 17 states (link).
11	Innovative Coordinated Access and Mobility Grants (ICAM) (link)  To improve access to public transportation by building partnerships among health, transportation and other service providers.	Eligible activities include innovative projects for the transportation disadvantaged that will improve the coordination of transportation services and non-emergency medical transportation services.	In 2018, there were two funding opportunities under the initiative; the Innovative Coordinated Access and Mobility (ICAM) Pilot Program and Human Services Coordination Research (HSCR) grants.  In 2021, only the ICAM funding was available. FTA last announced a Notice of Funding Opportunity Due December 6, 2021.
12	<ul> <li>Integrated Mobility Innovation (IMI) (link)</li> <li>Program goals are:         <ul> <li>Enhance transit industry preparedness for IMI</li> </ul> </li> <li>Assist the transit industry to develop the ability to integrate IMI practices with existing public transit service with</li> <li>Validate the technical and institutional feasibility of IMI business models, and document IMI best practices that may emerge from the demonstrations</li> <li>Measure the impacts of IMI on travelers and transportation systems</li> <li>Examine relevant public sector and Federal requirements, regulations, and policies that may support or hamper the public transit sector's adoption of IMI</li> </ul>	Eligible Activities fall under three research focus areas:  Mobility on Demand Transit Automation Mobility Payment Integration  Activities can include: Planning and developing business models Obtaining equipment and service Acquiring or developing software and hardware interfaces to implement the project Operating the demonstration Providing data to support performance measurement and evaluation	In 2020, \$20.3 million in funding was granted to 25 projects in 23 states (press release link).  FTA last announced a Notice of Funding Opportunity due December 6, 2021.

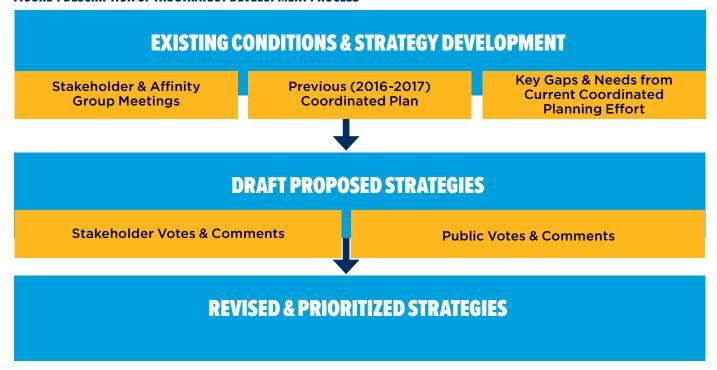
	Federal Program	Eligibility	Application
13	Low or No Emission Vehicle Program – 5339(c)  Provides funding to state and local governmental authorities for the purchase or lease of zero-emission and low-emission transit buses as well as acquisition, construction, and leasing of required supporting facilities.	Eligible activities include: Purchasing or leasing low- or no-emission buses Acquiring low- or no-emission buses with a leased power source Constructing or leasing facilities and related equipment (including intelligent technology and software) for low- or no-emission buses Constructing new public transportation facilities to accommodate low- or no-emission buses Rehabilitating or improving existing public transportation facilities to accommodate low- or no-emission buses	In 2021, \$192 million in funding was granted to 49 projects in 46 states/territories (link).  FTA last announced a Notice of Funding Opportunity due May 31, 2022 (link).
14	Metropolitan & Statewide Planning and Non-Metropolitan Transportation Planning – 5303, 5304, 5305 (link)  Provides funding and procedural requirements for multimodal transportation planning in metropolitan areas and states. Planning needs to be cooperative, continuous, and comprehensive, resulting in long-range plans and short-range programs reflecting transportation investment priorities.	<ul> <li>Eligible planning activities:</li> <li>Support the economic vitality of the metropolitan area, especially by enabling global competitiveness, productivity, and efficiency</li> <li>Increase the safety of the transportation system for motorized and nonmotorized users</li> <li>Increase the security of the transportation system for motorized and nonmotorized users</li> <li>Increase the accessibility and mobility of people and for freight</li> <li>Protect and enhance the environment, promote energy conservation, improve the quality of life, and promote consistency between transportation improvements and State and local planned growth and economic development patterns</li> <li>Enhance the integration and connectivity of the transportation system, across and between modes, for people and freight</li> <li>Promote efficient system management and operation</li> <li>Emphasize the preservation of the existing transportation system</li> </ul>	Funds are apportioned to states by a formula that includes each state's urbanized area population in proportion to the total urbanized area population for the nation, as well as other factors. States can receive no less than 5 percent of the amount apportioned. These funds, in turn, are sub-allocated by states to MPOs by a formula that considers each MPO's urbanized area population, their individual planning needs, and a minimum distribution.  IIJA will be allocating between \$185 million and \$206 million for planning programs each year through FY 2026.
15	Public Transportation Emergency Relief Program – 5324 (link)  To aid public transit operators in the event of a declared emergency, including natural disasters.	The program allocates funds to assist public transportation system sin paying for protection, repair, and/or replacement of assets including structures, technology, vehicles, and other equipment that are susceptible to destruction or have been destroyed in the wake of disaster. The program authorizes the funding of the following activities: operating costs of evacuation; rescue operations; temporary public transportation service; and reestablishing, expanding, or relocating service before, during or after an emergency.	On March 13, 2020, FTA announced federal assistance under the Emergency Relief Program was expanded to help transit agencies respond to COVID-19 in states where the Governor has declared an emergency (link).

	Federal Program	Eligibility	Application
16	Public Transportation Innovation – 5312 (link)  Provides funding to develop innovative products and services assisting transit agencies in better meeting the needs of their customers.	Eligible activities include research, development, demonstration, deployment projects, and evaluation of technology of national significance to public transportation.	Funds may be allocated on a discretionary basis. No recent NOFAs available.
17	Real-Time Transit Infrastructure and Rolling Stock Condition Assessment Research and Demonstration Program (link)  Funds cooperative agreements to engage in demonstrations to assess and identify infrastructure deficiencies in public transportation rolling stock via innovative technologies to keep public transit assets in a state of good repair.  Intended to help transit agencies:  Explore advanced cutting-edge technologies that can provide real-time condition assessment of transit capital and facilities Allow a more effective way for transit agencies to assess, detect, monitor and track deficiencies and defects related to infrastructure and rolling stock  Evaluate the cost-effectiveness and the practicality of proposed state-of-the art solutions	This program is a research demonstration program and not a capital procurement program. The project proposals must include a research/synthesis phase, a development phase, and a demonstration phase. All phases are critical to project selection.  To ensure proposed demonstration projects address the needs of transit agencies, FTA requires that applicants identify partnerships with at least one transit agency. FTA will assess the strength of those partnerships as part of its evaluation of applications.	Funding availability depending on FTA's Research, Development, Demonstration and Deployment Program. No recent NOFAs available.
18	Redesign of Transit Bus Operator Compartment to Improve Safety, Operational Efficiency, and Passenger Accessibility (Bus Operator Compartment) Program  Support research projects to develop transit bus operator compartment designs that improve bus operator and public safety as well as bus operator access to vehicle instruments and controls without hindering the accessibility of passengers.	Eligible proposals should be separated into a research phase and design phase, and must:  Partner with a transit agency and transit vehicle manufacturer to ensure redesigns are feasible and can be manufactured into a prototype  Include a cost-benefit analysis of the redesign  Fund cooperative agreements into partnership with bus manufacturers, technology vendors, vehicle engineering and design firms, and transit agencies  Meet the three main objectives: operator safety, operational efficiency, and passenger accessibility.	Last funding grants were announced October 8, 2020 for \$9.1 million (link).
19	Route Planning Restoration Program	Grants are awarded to transit route planning activities that are designed to:  Increase ridership and reduce travel times, while maintaining or expanding the total level of vehicle revenue miles of service provided in the planning period  Make service adjustments to increase the quality or frequency of service provided to low-income riders and disadvantaged neighborhoods or communities	On June 2, 2022, the FTA announced 50 transit agencies in 24 states will share \$25 million to help restore and improve service that has been affected by the COVID-19 pandemic (link).

	Federal Program	Eligibility	Application
20	State of Good Repair (SOGR) Grants – 5337 (link)  Funds through statutory formulas to pay for the development and implementation of transit asset management (TAM) plans. Funds can also be triggered to provide capital assistance for maintenance, replacement, and rehabilitation schemes of high-intensity fixed guideway and bus systems with the goal of maintaining public transit assets and ensuring their state of good repair.	Eligible recipients are state and local government authorities in urbanized areas with fixed guideway and high intensity motorbus systems that have maintained revenue service for at least seven years. Thus, locations under the purview of the CSP are likely not eligible, unless operations of buses have occurred on high-occupancy vehicle (HOV) or exclusive bus rapid transit lanes for over seven years.	IIJA has programmed over \$4 billion annually for SOGR through FY 2026.
21	Technical Assistance and Standards Development – 5314(a)  This funding intends to aid the development of technical assistance programs and actions that will enhance the service and operations of public transportation. Another goal of the funding is to bolster the development and support of transit workers.		Formula funding includes \$62 million from FY 2022 through FY 2027.
22	Transit Cooperative Research Program (TCRP) – 5312(i) (link)  TCRP acts as an action-oriented research funding program that provides \$34.4 million in funding for near-term solutions for transit challenges. Essentially, TCRP operationalizes research and best practices with regards to transit operations, adoption of technology adapted from related industries, and customer service enhancements.  This program is crucial to the development of the transit industry as it provides a means for agencies to remain competitive against new and sometimes fleeting industry disruptors like transit network connectors (Uber, Lyft), and service growing population densities and mobility demands.	TCRP products—such as transit security guidelines, new transit paradigms, transit industry best practices, exploratory idea transit practice and testing prototypes, new planning and management tools, and rail and bus certification programs—all help develop and equip a quality transit workforce to meet new challenges and opportunities.	Funds are allocated by Congress annually. There are no minimum matching requirements.
23	Zero Emission Research Opportunity (ZERO)  Work with the public transportation industry to solve challenges, increase efficiency, and reduce the costs and risks of deploying zero-emission vehicles in transit service.	Eligible activities involving low- or no-emission vehicles, zero-emission vehicles, or associated advanced technology:  Research  Development  Demonstration  Deployment projects  Evaluation of technology of national significance to public transportation	Last funding availability was announced November 2016 (NOFA link) for \$2.75 million.



### FIGURE 1 DESCRIPTION OF THE STRATEGY DEVELOPMENT PROCESS



# EXISTING CONDITIONS AND STRATEGY DEVELOPMENT

Between June to October 202, the planning team compiled a comprehensive summary of existing conditions and needs for Ventura County. The planning team spoke with a variety of local and countywide stakeholders (including government agencies and human services organizations) in both individual meetings and "affinity groups" arranged around a common them (e.g., education). Past plans were also consulted, particularly the previous 2016-2017 Coordinated Plan and its recommended strategies—some of which were implemented and some of which remain ongoing.

Following this review, the planning team set standards for the creation of a strategy. As a locally-developed plan with a comprehensive countywide scope, multiple options were allowed to bring a strategy into this plan. Draft strategies were selected by having met at least two of the following conditions:

- Recommended in at least two separate meetings involving stakeholders
- Mentioned in an incomplete or ongoing strategy from the previous (2016-2017)
   Coordinated plan and marked as "High" or "Very High" priority
- Addresses a key gap/need from the Technical Memorandum of Existing Conditions

## **Draft Proposed Strategies**

In April 2022, the draft strategies following the above conditions were shared with all participating Coordinated Plan stakeholders and transit operators for a full review. They included preliminary data details of the rationale for inclusion. implementation steps, and suggested types of organizations which would be responsible for implementation. Upon receiving these strategies, stakeholders were given an online survey. For each strategy, stakeholders were asked to provide optional comments and assign each recommendation a score of 1 to 5 (5 being the highest) on each of the following concepts:

- Is this a cost-effective use of limited resources?
- Does this recommendation help encourage more transit ridership instead of single-occupancy vehicles?
- Does this recommendation support greater social equity to the benefit of the county's vulnerable communities?
- Is the implementation of this strategy anticipated to be difficult?

During the same timeframe, members of the public were asked to provide which of the 10 strategies should receive 3 votes each (handed to them in the form of adhesive dots to place on boards listing the strategies).

For both audiences, strategies were presented with identical names and organized into one of three categories (*Programs & Services, Infrastructure, and Policies*).

## **Revised and Prioritized Strategies**

In May 2022, the 10 strategies were reorganized and prioritized based on the results and responses from feedback to date.

Each strategy received three rankings based on the cumulative score of each of the three questions stakeholders were asked pertaining to cost-effectiveness, ridership, and equity (implementation was not counted as it should not be considered a barrier to prioritizing strategies). Based on the sum of the three scores, each strategy received a ranking, which is listed in the second column in Figure 2. The third column is a ranking of each strategy based on the total number of votes given by the general public across multiple pop-up meetings. These two rankings then combined to produce a single number, which is shown in the fourth column. Because these are rankings, the lower numbers equate to the more favorably received strategies by participating stakeholders and public members. Those which were the five most favorable were placed in the "High Priority" tier of strategies, and the remaining five strategies were placed in the "Medium Priority" tier.

# Details on the prioritization tiers include:

High Priority – To begin meeting the identified gaps and needs, VCTC should consider prioritizing these basic investments and programs in coordination with local and regional stakeholders. These are strategies which rose to the top based on enthusiasm and support from stakeholders and the public.

Medium Priority – The impacts of these strategies are also consequential, but they are not the highest priority.

Although the full rollout of these strategies may occur later in the 5-year timeframe, some Medium Priority strategies may benefit from initial steps taken in the short-term.

Before proceeding with a detailed profile of all 10 strategies (in descending order of priority), some caveats at this stage of the process should be noted:

- The determinations of relative cost, ridership potential, social equity potential, and ease of implementation were initially shaped by an interpretation of the average stakeholder responses and rankings to each strategy in the survey.
- The inclusion of a strategy does not guarantee any particular action will be taken or that funding is available.
- Even if any of the following strategies, regardless of priority, are fully implemented over the next 2 years, implementation will require continued marketing, adjustments, and monitoring of the strategies' respective performance leading up to the next scheduled Coordinated Plan update—especially in outcomes related to ridership, cost-effectiveness, and racial equity.

#### FIGURE 2 PRIORITIZED STRATEGIES

Strategy	Ranking in Stakeholder Votes	Ranking in Public Pop-Up Votes	Combined Ranking	Priority	Category
Document Accessibility of all Stations and Stops Countywide	1	3	4	High Priority	Infrastructure
Continue Standardizing and Regularly Updating User Information on Existing Countywide Transportation Programs and Services	3	1	4	High Priority	Policies
Continue Procuring Wheelchair Accessible Vehicles	4	3	7	High Priority	Policies
Consolidate All ADA Eligible Processes and Rider Databases	4	3	7	High Priority	Policies
Expand Travel Training	2	7	9	High Priority	Programs/ Services
Pilot On-Demand Medical Rides	10	2	12	Medium Priority	Programs/ Services
Study Reduced/Fare Free Programs	9	6	14	Medium Priority	Programs/ Services
Study Volunteer Driver Programs	9	6	15	Medium Priority	Programs/ Services
One-Seat Demand Response	7	9	16	Medium Priority	Programs/ Services
Feeder Services to Existing Regional and Inter-County Transit hubs	7	10	17	Medium Priority	Programs/ Services

COMMENT	COMMENT	DATE	SOURCE	PROJECT TEAM RESPONSE
NO.	SOMMENT	RECEIVED	5551152	1103201 12 111 1125 01102
1	I agree with the comment that there is a lack of specificty in the prior Coordinated Transportation Plan. When the original plan was done, the ED wanted it ot be as undemanding as possible, allowing nothing that any of the providers could be on the hook for. 2017 plan started to correct that.	6/14/2022	CTAC/SSTAC	General comment.
2	Based on the UZA data scheduled to be released by the Census Bureau in July, the number and type of UZAs may change.	6/14/2022	CTAC/SSTAC	No updates to UZA at the time of the writing of the revised draft plan.
3	Something is wrong with the 2016 populations on Figure 8. Is it jobs? Where is Oxnard?	6/14/2022	CTAC/SSTAC	Figure 8 summarizes population projections by jurisdiction. The latest SCAG projections (June 2022) do not provide jurisdiction-level data. For that reason, the analysis is updated to include both California Department of Finance county-level population and employment projections as well as a high-level summary of the latest SCAG projections, with qualifiers that both data sources use different inputs and assumptions.
4	Again, on page 12, by throwing in "Blacks", I get the feeling that this is cookie cutter, not looking at Ventura County.	6/14/2022	CTAC/SSTAC	Research has shown transit use is comparatively higher amongst non-White residents, particularly Black, Latinx, and other communities of color (e.g., BIPOC communities). Though they make up a small proportion, people who identify as Black/African American are 2.4% (or greater than 20,000 people) of the County's overall population.
5	Something is wrong with Figure 11. The location of Oak Park is wrong, it is literally where the "Oaks" in Thousand Oaks is, and the community assets shown between the title "Oak Park" and the cities of Simi Valley and Moorpark and east of SR 23 are, I believe, the sheriff substation and teh Calleguas Water District Headquarters.	6/14/2022	CTAC/SSTAC	Updated all maps with new placement of Oak Park label. Major employers, which includes the Ventura County Sheriff's Department, are included as one element of the Community Assets layer.
6	Page 17, fixed route providers. There should be some recognition of the LA Metro Route 161, which provies half hour local service between Oak Park and Thousand Oaks (and Woodland Hills) M-F, and hourly service on the weekends. Also, LADOT Commuter Express provides peak hour commute service between Thousand Oaks, Oak Park, and Downtown LA, M-F. While not part of Ventura County, they play a significant part in the transportation in the aeraincluding access to Kaiser Woodland Hills.	6/14/2022	CTAC/SSTAC	Updated Figures 11 and 13 to include LADOT Commuter Express routes and LA Metro Route 161. Added description of LADOT Commuter Express and LA Metro routes serving Ventura County in the 'Public Fixed-Route Services' section.
7	Transfesr with LA ACCESS from east county services. This should be mentioned.	6/14/2022	CTAC/SSTAC	InterCity Regional ADA/Dial-a-Ride Service' description
8	East County it should be noted that the City of Thousand Oaks provides the transit services for Westlake Village and Agoura Hills. They have access to LA Metro Measure A and C funds, as well as TDA.	6/14/2022	CTAC/SSTAC	Updated under TOT fixed-route and specialized transportation service descriptions.
9	Add the Ventura Airporter. I understand had suspended service, but it is back in operation, between Ventura, Oxnard (airport) and LAX. 10 round trips daily. No comparable service from east county (Thousand Oaks/Camarillo since "The	6/14/2022	CTAC/SSTAC	Added service and operations details for the Ventura Airporter to revised draft.
10	I'm not clear how to say thisor to whom, but my casual observation is that the Ventura Shuttle (referenced as Airporter) no longer operates out of Oxnard Airport. You may want to check the actual locations served, and the number of trips offered directly with the Airporter prior to inserting any information-as they, like us all-continue to figure out post-COVID logistics.  https://www.venturashuttle.com/schedule.html	6/14/2022	CTAC/SSTAC	Added service and operations details for the Ventura Airporter to revised draft.
11	Add something to Accessibility of all transit stops (page 47) to include/encourage participation by Caltrans. They have adopted "complete street" policies. Lets see if that means bus stops on SR 33, 150, 126, 232, and possible even a stop at La Conchita on Highway 101.	6/14/2022	CTAC/SSTAC	Added to 'Short-Term Implementation Steps'.

COMMENT	COMMENT	DATE	SOURCE	PROJECT TEAM RESPONSE
NO.		RECEIVED		
12	I don't understand the issues with Continue Procuring Wheelchair-Accessible Vehicles (High Priority Infrastructure Strategy) (page 51)	6/14/2022	CTAC/SSTAC	This recommendation, a "high priority" from the 2016-2017 Coordinated Plan, continued to be suggested in current Coordinated Plan meetings with Senior Concerns and the Arc. There was also concern from transit operators that some recently purchased vehicles were not necessarily accomodating of all mobility devices. For example, several operators mentioned riders with wheelchairs struggled to fit in newer, smaller wheelchair-accessible vehicles, which often led to rescheduling.
13	Free fares are constrained by the unreasonable farebox recovery requireemnts. VCTC should pursue legislation to allow the Commission to waive the requirement where it approves free fare services.	6/14/2022	CTAC/SSTAC	General comment. This strategy is being explored as part of the TIES study and will not be addressed within the Coordinated Plan.
14	Although more for the TIES study, I personally believe that VCTC should take over all the ADA and Senior transit services currently provided by the operators. At a minimum, the ADA services, but would also like services for over 65	6/14/2022	CTAC/SSTAC	General comment. This strategy is being explored as part of the TIES study and will not be addressed within the Coordinated Plan.
15	The latest population forecasts show zero pop growth for Ventura County over the next 30 years. If pop projections are critical to the analysis, I would recommend looking at the latest forecasts.	6/14/2022	CTAC/SSTAC	The latest SCAG projections (with the draft shared with individual jurisdictions in June 2022) do not provide jurisdiction-level data. For that reason, the analysis is updated to include both California Department of Finance county-level population and employment projections as well as a high-level summary of the latest SCAG projections, with qualifiers that both data sources use different inputs and assumptions.
16	Bus stops with no places to sit down should be illegal. I mean this in the most genuine literal way possible. Buses are the last line of defense and way to be independent for people who can't drive or walk for long distances (me). If I walk to the stop (already painful) and have to stand there for ten minutes waiting with no seats or benches, is that really accessible? And what about people with a lot more pain and mobility issues than me? All I really have to deal with is moderate foot pain, and that still has me leaning on a wall or sitting down on dirty pavement if I miss the bus and have to wait for the next one in 15 minutes/half an hour. There should be at least one seat at every bus stop. Yes, even the non-covered ones. If you're going to have kneeling buses and priority seating and pretend to care about disabled folks in that way, at least do this too.	6/14/2022	VCTC Social Media	Benches may not be feasible at all transit stops. The project team will update the first strategy to incorporate benches, with a phased approach that increases the availability of benches over time.
17	5310 funds do not require that EVERY vehicle be w/c accessible. The requirement is that the vehicle is used in senior/disabled transportation. The ADA does not require 100% fleet accessibility - it requires 100% service accessibility upon request	6/14/2022	CTAC/SSTAC	Updated in revised draft.
18	(pg. 11) Necesary to use "city?"	6/28/2022	Thousand Oaks Transit	Removed 'city' from Figure 8 table.
19	(pg. 11) Are we sure about these projections? TO has had multiple years of population decline and is now number three after Oxnard and Simi Valley. I don't see our agency accounting for 26% of the population growth in the county in the next 25 years. Also Oxnard missing?	6/28/2022	Thousand Oaks Transit	At the time of this analysis (Summery 2019), the Coordinated Plan used the latest publicly available SCAG projections. As of June 2022, SCAG has performed a preliminary update of its county-level projections and jurisdiction-level data is not yet available. For that reason, projections shown in Figure 8 will be removed to avoid confusion. The analysis is updated to include both California Department of Finance county-level population and employment projections as well as a high-level summary of the latest SCAG projections, with qualifiers that both data sources use different inputs and assumptions.
20	(pg. 22 for Moorpark City Transit ADA Paratransit & Senior Dial-a-Ride) Both incorrect and redundant. Should be one entry for Moorpark like there is for TOT. The Service Areas listed in both reflects ECTA services, not local Moorpark Service.	6/28/2022	Thousand Oaks Transit	Updated in revised draft.

COMMENT NO.	COMMENT	DATE RECEIVED	SOURCE	PROJECT TEAM RESPONSE
21	(pg. 23) Note that the LA ACCESS transfers occur at the Thousand Oaks Transportation Center.	6/28/2022	Thousand Oaks Transit	Updated in revised draft.
22	(pg. 23 for Moorpark City Transit ADA Paratransit & Senior Dial-a-Ride) Not correct.	6/28/2022	Thousand Oaks Transit	Updated in revised draft.
23	(pg. 23 for Moorpark City Transit ADA Paratransit & Senior Dial-a-Ride) I don't believe this is correct, it's ADA qualifying? Highlighted area is not correct.	6/28/2022	Thousand Oaks Transit	Updated in revised draft.
24	(pg. 23 for Moorpark City Transit ADA Paratransit & Senior Dial-a-Ride) Please consult with Moorpark staff. As written, this doesn't reflect their services.	6/28/2022	Thousand Oaks Transit	Updated in revised draft.
25	(pg. 31) Since so many of these meetings occurred at the height of the pandmic, is there any value to try to hold additional meetings to reflect current state of transit?	6/28/2022	Thousand Oaks Transit	Meetings held in Spring 2022 occurred as cases declined and Ventura County lifted its mask mandate. VCTC also held additional meetings with targeted stakeholders in Summer 2022. Cases are beginning to rise as of this writing, with State and County officials looking at the possibility of requiring indoor masking.
26	(pg. 32 Summary Table of Affinity Group Discussions) These are more current and additional meetings probably not needed.	6/28/2022	Thousand Oaks Transit	General comment.
27	To what extent did you get communication from unsheltered people?	7/7/2022	Commission	Outreach and engagement with unsheltered individuals was limited to community-based organizations who work with members of this community, though their primary focus is to support other affinity groups. For example, we engaged heavily with different Veterans organizations that regularly work with Veterans who are also unsheltered. We also engaged with The Arc and other educational institutions that work with individuals who also struggle with homelessness. Highlighting the need to expand outreach and engagement efforts to unsheltered individuals in the Conclusion section of the plan.
28	Important to remember a lot of people who don't know how to ride the bus. Travel training needs to be on the top.	7/7/2022	Commission	Since no additional input has been raised to prioritize travel training from stakeholder and community engagement, the ranking of this strategy stays the same. Although not a topranked strategy, should the opportunity arise (e.g., available funding and staff resources) to support travel training, VCTC and its implementation partners can expand travel training and focus efforts on implementing this strategy in the near-term.
29	It's a lot of info but this is so important we keep these critical services in mind; County has been a partner in IDing needs	7/7/2022	Commission	General comment.
30	Comments from commission so far were very important underscoring critical nature of this plane. Slide relative to the questions asked of stakeholders, that was very thoughtful.	7/7/2022	Commission	General Comment; Draft Plan highlights key topic areas noted in the questions asked of stakeholders who reviewed and prioritized strategies. Detailed questions are included in the Appendix.
31	Fillmore has been grappling ability to provide training in Spanish from Spanish- speaking people and who like people in their community. We're working on it but we could do more.	7/7/2022	Commission	Highlighting the need to expand outreach and engagement efforts to Spanish-speaking individuals in the Conclusion section of the plan.
32	Communities that treat unsheltered and low income are the hardest to make sure to get medical care; Please add in Westminster Free Clinic as a partner and resource as you continue.	7/7/2022	Commission	Highlighting the need to further outreach and engagement efforts to unsheltered and low-income individuals in the Conclusion section of the plan. Also called out Westminster Free Clinic as a potential community-based organization VCTC and its implementation partners should consider building relationships with to build connections with hard-to-reach communities.

COMMENT NO.	COMMENT	DATE RECEIVED	SOURCE	PROJECT TEAM RESPONSE
33	I have SCAGs pop estimates by City, but they asked we only use them for internal purposes until they publish them officially. I would recommend presenting the DOF at County level. DOF also has population age forecasts if you are interested.	7/6/2022	CTAC/SSTAC	At the time of this analysis (Summery 2019), the Coordinated Plan used the latest publicly available SCAG projections. As of June 2022, SCAG has performed a preliminary update of its county-level projections and jurisdiction-level data is not yet available. For that reason, projections shown in Figure 8 will be removed to avoid confusion. The analysis is updated to include both California Department of Finance county-level population and employment projections as well as a high-level summary of the latest SCAG projections, with qualifiers that both data sources use different inputs and assumptions.
34	I noticed a few discrepancies on page 26 of the Existing Draft Document:  1. Our fare schedule is \$1.50 general fare, \$4.00 for a day pass and Tokens are available at a 20% discount, 25 Tokens for \$30.00. SEniors 65 to 74, Medicare Card holders and ADA are 1/2 price (\$0.75) and \$2.00 for a day pass (ID required). Seniors 75 & over (ID required) and children under 45" tall ride for free.  2. Our weekend trolley runs until 8 PM and has 1 hour headway for most of the route. What happens is the weekend trolley alternates every hour from the A route to the B. So the 2 hour headway only applies to the East end portion of the A route and teh Ojai Valley Inn on the B route. The rest of the 2 routes are teh same for both A and B.  3. The weekday trolley normally has a 1/2 hour headway with both A and B routes running. We currently have only the A route running (extended to 7:30 PM, on weekdays due to reduced ridership and being short of drivers because of COVID. We plan to bring back the B route as soon as we can hire enough drivers, but that has been very challenging as I am sure you are aware.	5/3/2022	City of Ojai	Updated pricing and route information on the description, as well as mentioning plans to bring back weekday B service.
35	The maps all place Oak Park in the middle of the Tierra Rejada Valley. It is a error repeated. Does not affect the recommendations, etc., but it would be nice to have it cleaned up.	7/5/2022	CTAC/SSTAC	Updated all maps with new placement of Oak Park label
36	One-seat rider/easier regional paratransit is a priority	7/13/2022	VC AAA Transportation Committee	Since no additional input has been raised to prioritize one-seat rider/easier regional paratransit from stakeholder and community engagement, the ranking of this strategy stays the same. Although not a top-ranked strategy, should the opportunity arise (e.g., available funding, staff resources, or alignment with concurrent planning efforts) to support the implementation of a one-seat rider/easier regional paratransit service, VCTC and its implementation partners can focus efforts on implementing this strategy in the near-term.
37	The GO ACCESS services are available until midnight daily (In response to Fig	7/29/2022	GCTD	Updated GCTD's hours of operation in Figure 14.
38	14 - Summary Table of Demand Response Services) It is our understanding that this strategy of a single countywide ADA eligibility application and process as well as database has been in palce since at least 1997. VCTC Staffer Sue Munday was the original countywide ADA certifier. It has been contracted out to MMP for at least ten years. There has been a single, uniform application used by all of the operators since 2000. VCTC used to have the single database for all of the certifications. It is now with MMP. Consider this strategy should be recognized as implemented, if not complete. (In response to Fig. 21 - Coordinated Plan Strategies Rank Ordered and Organized by Category)	7/29/2022	GCTD	Updated strategy in revised draft. Revisions acknowledge uniform application and centralized database used by MMP while also highlighting the need for scheduling systems of individual providers to be better integrated with MMP's database. The updated strategy also highlights the need for streamlining fare and discount policies to improve the customer experience.

COMMENT NO.	COMMENT	DATE RECEIVED	SOURCE	PROJECT TEAM RESPONSE
39	This point is unclear. ADA and age are two different sets of qualifiers for DAR. (pg. 52, second bullet point)	7/29/2022	GCTD	Updated text to highlight differences in age thresholds and differences in ADA qualifiers.
	It is our understanding there are no operators issuing their own ADA cards. There was/is one uniform card already in existence. GCTD can provide a copy of one VCTC has provided to us in the past. (pg. 54, first bullet point under Short Term Implementation Strategies)	7/29/2022	GCTD	Removed mention of need to confirm one uniform ADA card in revised draft.

